

LABORATORY OF TREE-RING RESEARCH
THE UNIVERSITY OF ARIZONA
TUCSON

Tree-Ring Dates from Utah S-W

Southern Utah Area

Bryant Bannister Jeffrey S. Dean William J. Robinson

Laboratory of Tree-Ring Research

The University of Arizona

Tucson

1969

#### PREFACE

Nearly six years have elapsed since the Laboratory of Tree-Ring Research began its comprehensive review and re-analysis of all archaeological specimens from the Southwest. This is the sixth report, and fourteenth quadrangle, to be issued on the results of the review. The work has been supported by a series of grants, GS-247, GS-908, and GS-2232, awarded to The University of Arizona by the National Science Foundation. This support is most gratefully acknowledged.

Since the eventual objective of this study is a synthesis of South-western dendrochronology, we appeal to archaeologists and others who make use of the reports to furnish additional or corrective data at this time on site locations, descriptions, provenience, or alternate designations that may help enhance the value of the final synthesis.

Although I have assumed overall administrative responsibility for the project, the direct supervision has been handled by Jeffrey S. Dean who has directed all specimen dating work, and by William J. Robinson who has been in charge of the archaeological aspects of the study. The dating analyses presented in this report were performed by Dr. Dean. The illustrations are the work of John W. Hannah, Valerie Jackson Clark, and Forrest W. Meader. Martha H. Ames cheerfully shared many of the details of typing, data assembly, and proof-reading. To all these people, and to the many archaeologists and dendrochronologists upon whose work our results are based, I am deeply grateful.

Bryant Bannister

Tucson, Arizona April 30, 1969

# TABLE OF CONTENTS

		Page
PREFACE		ii
LIST OF FIGURES		vii
INDEX OF CROSS-REFERENCE OF	SITE DESIGNATIONS	viii
INTRODUCTION		. 1
THE CURRENT PROJECT		1
ORGANIZATION OF RESEARCH		2
PRESENTATION OF DATA		3
EXPLANATION OF SYMBOLS		4
TREE-RING DATES FROM ARCHAEO	LOGICAL SITES	10
* Indicates unda		
Map Reference Number	Name	Page
Trap Reference Namber	Name	rage
S-1.	Parunuweap Knoll	10
S-2.	Utah 42 Ws 36	*
T-1.	Cave du Pont	11
T-2.	- Not used -	*
т-3.	Zion National Park, ZNP-2	*
T-4.	Zion National Park, ZNP-3	*
T-5.	Zion National Park, ZNP-21	*
Т-6.	Bonanza Dune	*
U-1.	Coombs Site	12
U-2.	Kaiparowits Plateau	*
U-3.	Pantry Alcove Site	*
U-4.	The Observatory	*
U-5.	Pocket Hollow Farms II	*
U-6.	- Not used -	*
U-7.	Utah 42 Ka 547	14
V-1.	Henry 8:1 (GP)	*
V-2.	Horse Collar Ruin	, 15
V-3.	Natural Bridges Area	16
V-4.	Gravel House	*
V-5.	- Not used -	*
V-6.	John Palmer Canyon, Misc. I	*
V-7.	Sandy Camp	17
V-8.	Turkey House	*
V-9.	San Juan Canyon, Misc. I	*
V-10.	RB 682	*
V-11.	RB 683	*
V-12.	RB 686	*
V-13.	Forbidden Canyon, Misc. I	*

# TABLE OF CONTENTS, continued

Page

# TREE-RING DATES FROM ARCHAEOLOGICAL SITES, $\underline{\mathtt{continued}}$

# \* Indicates undated sites

Map Reference Number	Name	Page
V-14.	Andrew Delaney Site	*
V-15.	Baby Crib House	*
V-16.	Little Granary House	18
V-17.	Lone Tree Dune	*
V-18.	Bernheimer Alcove	*
V-19.	The Watchtower	*
V-20.	Utah 42 Sa 350	*
V-21.	Utah 42 Sa 352	*
V-22.	Steer Palace	*
V-23.	Widow's Ledge	*
V-24.	Mistake Alcove	*
V-25.	Rehab Center	*
V-26.	Scorup Pasture	*
V-27.	Lestaki Ruin	19
V-28.	Utah V:8:8 (ASM)	*
V-29.	Utah V:8:9 (ASM)	20
V-30.	Utah V:8:12 (ASM)	*
V-31.	Utah V:8:14 (ASM)	*
V-32.	Utah V:8:15 (ASM)	*
V-33.	Utah V:8:17 (ASM)	21
V-34.	Utah V:8:19 (ASM)	*
V-35.	Utah V:8:21 (ASM)	*
V-36.	Utah V:8:24 (ASM)	22
V-37.	Owachomo Bridge Ruin	23
V-38.	Utah V:8:29 (ASM)	24
V-39.	Utah V:8:32 (ASM)	25
V-40.	Utah V:8:37 (ASM)	*
V-41.	Utah V:8:43 (ASM)	*
V-42.	NA 8368	*
V-43.	Utah V:8:47 (ASM)	26
V-44.	Utah V:8:74 (ASM)	27
V-45.	Lost Mesa Group	28
V-46.	Upper Desha Pueblo	30
V-47.	NA 7549	31
V-48.	NA 7561	*
V-49.	Sand Dune Cave	32
V-50.	Small Jar Pueblo	34 *
V-51.	Roasting Pit Alcove	*
V-52. V-53.	NA 7568	*
V-53. V-54.	NA 7581	
V-54. V-55.	Pottery Pueblo	35
v-55. V-56.	Neskahi Village	36 *
	NA 7863	*
V-57.	Loper Ruin	х

# TABLE OF CONTENTS, continued

<u>Page</u>

# TREE-RING DATES FROM ARCHAEOLOGICAL SITES, continued

# \* Indicates undated sites

" Indicates une		
Map Reference Number	Name	<u>Page</u>
W-1.	Alkali Ridge	38
W-2.	Recapture Creek Area	39
W-3.	Cajon Group	*
W-4.	Holly House	40
W-5.	Horseshoe House	*
W-6.	Hovenweep Castle	*
W-7.	Square Tower Group	41
W-8.	Five Kiva House	42
W-9.	Butler Wash Area	43
W-10.	Fable Valley Group	44
W-11.	Abajo 6:4 (GP)	*
W-12.	Abajo 10:6 (GP)	*
W-13.	Abajo 10:7 (GP)	*
W-14.	Utah 42 Sa 1011	45
W-15.	Sage Park	*
W-16.	Coyote Ridge	*
W-17.	Ridge Site	46
W-18.	L-House	47
W-19.	Sandy Site	*
W-20.	Utah 42 Sa 222	48
W-21.	Utah 42 Sa 932	*
W-22.	Utah 42 Sa 935	*
W-23.	Utah 42 Sa 958	*
W-24.	Utah W:5:4 (ASM)	*
W-25.	Utah W:5:13 (ASM)	49
W-26.	Utah W:5:14 (ASM)	50
W-27.	Utah W:5:16 (ASM)	51
W-28.	Utah W:5:25 (ASM)	*
W-29.	Utah W:5:113 (ASM)	52
W-30.	Teepee Ruin	53
W-31.	Utah W:5:116 (ASM)	*
W-32.	Bare Ladder Ruin	54
W-33.	Utah W:5:119 (ASM)	*
W-34.	- Not used -	*
W-35.	Abajo 5:4 (GP)	55
W-36.	Abajo 5:6 (GP)	*
W-37.	Abajo 5:10 (GP)	*
W-38.	Abajo 5:11 (GP)	56
W-39.	Abajo 9:3 (GP)	*
W-40.	Abajo 9:4 (GP)	*
W-41.	Montezuma Canyon, Misc. I	*
W-42.	Utah W:5:39 (ASM)	57
W-43.	Utah W:5:50 (ASM)	58

# TABLE OF CONTENTS, continued

			<u>Page</u>
TREE-RIN	G DATES FROM ARCHAE	COLOGICAL SITES, continued	
	* Indicates un	ndated sites	
<u>Map</u>	Reference Number	<u>Name</u>	<u>Page</u>
	W-44.	Utah 42 Sa 971	*
*	W-45.	Grand Gulch	59
	W-46.	Monument Ruins	*
REFERENC	EES		60

# LIST OF FIGURES

		Page
Figure 1	Location of Sites in Utah V	6
Figure 2	Location of Sites in Utah W	7
Figure 3	Sequence of Chronological Components in Utah V	8
Figure 4	Sequence of Chronological Components in Utah W	9

# INDEX OF CROSS-REFERENCE OF SITE DESIGNATIONS

# \* Indicates primary site reference

Abajo 5:4 (GP)	*
Abajo 5:6 (GP)	*
Abajo 5:10 (GP)	*
Abajo 5:11 (GP)	*
Abajo 6:4 (GP)	*
Abajo 7:13	See Alkali Ridge
Abajo 9:3 (GP)	*
Abajo 9:4 (GP)	*
Abajo 10:6 (GP)	*
Abajo 10:7 (GP)	*
Abajo 12:2 (GP)	See Square Tower Group
Alkali Ridge	*
Andrew Delaney Site	*
Baby Crib House	*
Bare Ladder Ruin	*
Bernheimer Alcove	*
Bonanza Dune	*
Bug Mesa Ruins (Fewkes)	See Monument Ruins
Catan Cuawa	*
Cajon Group	*
Cave Du Pont	
Colorado A:9:9 (GP)	See Holly House
Cool Spring House	See Cajon Group *
Counts Bides	*
Coyote Ridge	•
Fable Valley Group	*
Five Kiva House	*
Forbidden Canyon Misc. I	*
Totaldan danyon Maser 1	
Golden Stairs Site	*
Grand Gulch	*
Gravel House	*
Guardian Pueblo	See Lost Mesa Group
Henry 8:1 (GP)	*
Henry 8:3 (GP)	See Bare Ladder Ruin
Henry Mts. 14:7 (GP)	See Pottery Pueblo
High Cliff House	See Fable Valley Group
Holly House	*
Horse Collar Ruin	*
Horseshoe House	*
Hovenweep Castle	*
Hunsaki	See Bare Ladder Ruin
- · · · · · · · · · · · · · · · · · · ·	
Inaccessible Cave	See Fable Valley Group
John Palmer Canyon Misc. I	*

# INDEX OF CROSS-REFERENCE, continued

Kaiparowits Plateau	*
L-House	*
LA 1280	See Alkali Ridge
Lestaki Ruin	*
Little Granary House	*
Lone Tree Dune	*
Loper Ruin	*
Lost Mesa Group	*
Mistake Alcove	*
Montezuma Canyon Misc. I	*
Monument Ruins	*
NA 3317	See Horse Collar Ruin
NA 3715	See Loper Ruin
NA 3716	See Loper Ruin
NA 4075	See Lost Mesa Group
NA 4083	See Little Granary House
NA 4209	See Little Granary House
NA 5374	See Cave Du Pont
NA 5815	See Upper Desha Pueblo
NA 7139	See Roasting Pit Alcove
NA 7409	See RB <b>682</b>
NA 7519A	See Lost Mesa Group
NA 7420B	See Lost Mesa Group
NA 7520C	See Lost Mesa Group
NA 7523	See Sand Dune Cave
NA 7537	See Small Jar Pueblo
NA 7549	*
NA 7561	*
NA 7568	*
NA 7581	*
NA 7648A	See RB 683
NA 7713	See Pottery Pueblo
NA 7719	See Neskahi Village
NA 7863 NA 8368	*
NA 8442	See RB 686
Natural Bridges Area	*
Neskahi Village	*
Neskani Village	
The Observatory	*
Owachomo Bridge Ruin	*
Darabase Allerson Cibe	<b>.</b>
Pantry Alcove Site	*
Parunuweap Knoll	*
PE 7 Pocket Hollow Forms II	See Little Granary House
Pocket Hollow Farms II Pottery Pueblo	*
Tottery ruebro	
RB 682	*
RB 683	*
RB 686	*

# INDEX OF CROSS-REFERENCE, continued

Recapture Creek Area	*
Rehab Center	*
Ridge Site	*
Roasting Pit Alcove	*
Ruin 7 (Prudden)	See Monument Ruins
110111 / (1100001)	bee nonument Rains
Sage Park	*
Sand Dune Cave	*
Sandy Camp	*
Sandy Site	*
San Juan Canyon Misc. I	*
Scorup Pasture	*
Segazlin Mesa	See Lost Mesa Group
Segitzin Ruin	See Lost Mesa Group
Site 1 (Morss)	See Coombs Site
Site 4 (Steward)	
	See Loper Ruin
Site 6, Johnson Canyon	See Five Kiva House
Site 8 (Steen)	See Horse Collar Ruin
Site 9 (Steen)	See Bare Ladder Ruin
Site 74 (Nelson)	See Grand Gulch
Small Jar Pueblo	*
Square Tower Group	*
Steer Palace	*
Tcamahia Pueblo	See Lost Mesa Group
Teepee Ruin	*
Turkey House	•
Turkey house	
Upper Desha Pueblo	*
Utah V:8:4 (ASM)	See Lestaki Ruin
Utah V:8:8 (ASM)	*
Utah V:8:9 (ASM)	*
Utah V:8:12 (ASM)	*
Utah V:8:14 (ASM)	*
Utah V:8:15 (ASM)	*
Utah V:8:17 (ASM)	*
Utah V:8:19 (ASM)	*
Utah V:8:21 (ASM)	*
Utah V:8:24 (ASM)	*
Utah V:8:25 (ASM)	See Owachomo Bridge Ruin
Utah V:8:29 (ASM)	*
	*
Utah V:8:32 (ASM)	
Utah V:8:37 (ASM)	*
Utah V:8:43 (ASM)	*
Utah V:8:45 (ASM)	See Horse Collar Ruin
Utah V:8:47 (ASM)	*
Utah V:8:74 (ASM)	*
Utah V:13:59 (MNA)	See RB 682
Utah V:13:164 (MNA)	See RB 683
Utah V:13:263 (MNA)	See RB 686
Utah W:5:4 (ASM)	*
	*
Utah W:5:13 (ASM)	
Utah W:5:14 (ASM)	*

# INDEX OF CROSS-REFERENCE, $\underline{\text{continued}}$

Utah W:5:16 (ASM)		
Utah W:5:39 (ASM) Utah W:5:113 (ASM) Witah W:5:114 (ASM) Witah W:5:114 (ASM) Witah W:5:116 (ASM) W:5:116 (ASM) Witah W:5:116 (ASM) Witah W:5:119 (	Utah W:5:16 (ASM)	*
Utah W:5:10 (ASM) Utah W:5:113 (ASM) Witah W:5:114 (ASM) See Teepee Ruin Witah W:5:116 (ASM) Witah W:5:118 (ASM) Witah W:5:119 (ASM) Witah W:5:110 (ASM) Witah W:5:10 (ASM)	Utah W:5:25 (ASM)	*
Utah W:5:113 (ASM)	Utah W:5:39 (ASM)	*
Utah W:5:114 (ASM) Utah W:5:118 (ASM) Wish W:5:119 (ASM) Wish W:5:119 (ASM) Wish W:5:119 (ASM) Witah W:5:119 (ASM) Witah W:5:119 (ASM) Witah W:16:1 (ASM) Witah W:16:	Utah W:5:50 (ASM)	*
Utah W:5:116 (ASM) Utah W:5:118 (ASM) Utah W:5:118 (ASM) Watah W:16:1 (ASM) Watah W:16:1 (ASM) Watah W:16:1 (ASM) Watah W:2 Ga 34 Watah W:2 Ga 34 Watah W:2 Ga 103 Watah W:2 Ka 368 Watah W:2 Ka 368 Watah W:2 Ka 524 Watah W:2 Ka 528 Watah W:2 Ka 528 Watah W:2 Ka 528 Watah W:2 Ka 1076 Watah W:2 Ka 1168	Utah W:5:113 (ASM)	*
Utah W:5:116 (ASM) Utah W:5:118 (ASM) Utah W:5:119 (ASM) Witah W:5:116 (ASM) Witah W:5:116 (ASM) Witah W:5:117 (ASM) Witah W:5:118 (ASM) Witah W:5:118 (ASM) Witah W:5:118 (ASM) Witah W:5:119 (ASM) Witah W:5:119 (ASM) Witah W:5:119 (ASM) Witah W:5:119 (ASM) Witah W:5:110 (ASM) Witah W:5	Utah W:5:114 (ASM)	See Teepee Ruin
Utah W:5:119 (ASM) Utah W:16:1 (ASM) Utah W:16:1 (ASM) Utah 42 Ga 34  Utah 42 Ga 103  Utah 42 Ka 368  Utah 42 Ka 524  Utah 42 Ka 528  Utah 42 Ka 528  Utah 42 Ka 547  Utah 42 Ka 1076  See Bonanza Dune Utah 42 Ka 1168 See Cave Du Pont Utah 42 Sa 219 See Sandy Site Utah 42 Sa 219 See Sandy Site Utah 42 Sa 315 See Sandy Site Utah 42 Sa 315 See Coyote Ridge Utah 42 Sa 352  Utah 42 Sa 355  Utah 42 Sa 355  Utah 42 Sa 363 See Lone Tree Dune Utah 42 Sa 364 See Loper Ruin See Steer Palace St	Utah W:5:116 (ASM)	
Utah W:16:1 (ASM) Utah 42 Ga 34 Utah 42 Ga 103 See Coombs Site Utah 42 Ka 368 Utah 42 Ka 368 Utah 42 Ka 524 Utah 42 Ka 528 See Golden Stairs Utah 42 Ka 528 See Pantry Alcove Site See Golden Stairs Utah 42 Ka 547 See Bonanza Dune Utah 42 Ka 1076 See Bonanza Dune Utah 42 Ka 1168 See Cave Du Pont Utah 42 Ka 1168 See Cave Du Pont Utah 42 Sa 207 See L-House See Ridge Site Utah 42 Sa 219 See Sandy Site See L-House See Sandy Site Utah 42 Sa 313 See Sage Park See Coyote Ridge See The Watchtower See The Watchtower See Sage Park See Loper Ruin See See The Watchtower See Steer Palace See Widow's Ledge See Widow's Ledge See Sandy Site See Ridge Site See Thouse See Sage Park See See The Watchtower See Sage Park See See The Watchtower See Sage Park See See The Watchtower See See Sage Park See See Sage Park See See The Watchtower See See Sage Park See See See Sage Park See	Utah W:5:118 (ASM)	See Bare Ladder Ruin
Utah 42 Ga 34 Utah 42 Ka 368 Utah 42 Ka 524 Utah 42 Ka 524 Utah 42 Ka 528 Utah 42 Ka 528 Utah 42 Ka 528 Utah 42 Ka 1076 Utah 42 Ka 1076 Utah 42 Ka 1168 See Pocket Hollow Farms I ** ** ** ** ** ** ** ** ** ** ** ** **	Utah W:5:119 (ASM)	*
Utah 42 Ga 103 Utah 42 Ka 368 Utah 42 Ka 528 Utah 42 Ka 528 Utah 42 Ka 528 Utah 42 Ka 528 Utah 42 Ka 547  Witah 42 Ka 1076 Utah 42 Ka 1076 Utah 42 Sa 1168 Utah 42 Sa 207 Utah 42 Sa 207 Utah 42 Sa 219 Utah 42 Sa 219 Utah 42 Sa 313 Utah 42 Sa 313 Utah 42 Sa 315 Utah 42 Sa 323 Utah 42 Sa 330 Utah 42 Sa 350 Utah 42 Sa 363 Utah 42 Sa 635 Utah 42 Sa 635 Utah 42 Sa 791 Utah 42 Sa 794 Utah 42 Sa 795 Utah 42 Sa 795 Utah 42 Sa 791 Utah 42 Sa 795 Utah 42 Sa 791 Utah 42 Sa 795 Utah 42 Sa 791 Utah 42 Sa 795 Utah 42 Sa 797 Utah 42 Sa 797 Utah 42 Sa 798 Utah 42 Sa 797 Utah 42 Sa 798 Utah 42 Sa 797 Utah 42 Sa 798 U	Utah W:16:1 (ASM)	See Monument Ruins
Utah 42 Ka 368 Utah 42 Ka 524 Utah 42 Ka 528 Utah 42 Ka 547 Utah 42 Ka 547 Utah 42 Ka 1076 Utah 42 Ka 1168 Utah 42 Ka 1168 Utah 42 Sa 45 Utah 42 Sa 207 Utah 42 Sa 219 Utah 42 Sa 219 Utah 42 Sa 313 Utah 42 Sa 315 Utah 42 Sa 315 Utah 42 Sa 350 Utah 42 Sa 350 Utah 42 Sa 364 Utah 42 Sa 364 Utah 42 Sa 364 Utah 42 Sa 369 Utah 42 Sa 375 Utah 42 Sa 364 Utah 42 Sa 364 Utah 42 Sa 364 Utah 42 Sa 365 Utah 42 Sa 366 Utah 42 Sa 368 Utah 42 Sa 369 Utah 42 Sa 360 Utah 42 Sa 364 Utah 42 Sa 635 Utah 42 Sa 635 Utah 42 Sa 635 Utah 42 Sa 791 Utah 42 Sa 793 Utah 42 Sa 794 Utah 42 Sa 795 Utah 42 Sa 936 Utah 42 Sa 795 Utah 42 Sa 935 Utah 42 Sa 935 Utah 42 Sa 935 Utah 42 Sa 935 Utah 42 Sa 799 Utah 42 Sa 935 Utah 42 Sa 799 Utah 42 Sa 935 Utah 42 Sa 936 Utah 42 Sa 937 Utah 42 Sa 936 Utah 42 Sa 936 Utah 42 Sa 937 Utah 42 Sa 936 Utah 42 Sa 937 Utah 42 Sa 936 Utah 42 Sa 936 Utah 42 Sa 937 Utah 42 Sa 936 Utah 42 Sa 936 Utah 42 Sa 937 Utah 42 Sa 936 Utah 42 Sa 937 Utah 42 Sa 936 Utah 42 Sa 937 Utah 42 Sa 938 Utah 42 Sa 938 Utah 42 Sa 939 Utah 42 Sa 936 Utah 42 Sa 937 Utah 42 Sa 936 Utah 42 Sa 936 Utah 42 Sa 937 Utah 42 Sa 938 Utah 42 Sa 938 Utah 42 Sa 939 Utah 42 Sa 938 Utah 42 Sa 939 Utah 42 Sa 938 Utah 42 Sa 939 Utah 42 Sa 939 Utah 42 Sa 939 Utah 42 Sa 930 Utah 42 Sa 931 Utah 42 Sa 932 Utah 42 Sa 936 Utah 43 Sa 936 Utah 43 Sa 936 Utah 44 Sa 94 Utah	Utah 42 Ga 34	See Coombs Site
Utah 42 Ka 524 Utah 42 Ka 528 Utah 42 Ka 528 Utah 42 Ka 518 Utah 42 Ka 1076 See Bonanza Dune Utah 42 Ka 1168 See Cave Du Pont Utah 42 Sa 45 Utah 42 Sa 207 See L-House Utah 42 Sa 219 See Sandy Site Utah 42 Sa 219 Utah 42 Sa 313 See Sage Park Utah 42 Sa 315 Utah 42 Sa 315 See Coyote Ridge Utah 42 Sa 323 See The Watchtower Utah 42 Sa 350 Utah 42 Sa 350 Utah 42 Sa 363 See Lone Tree Dune Utah 42 Sa 363 See Lone Tree Dune Utah 42 Sa 364 See Widow's Ledge Utah 42 Sa 635 See Mistake Alcove Utah 42 Sa 736 See Mistake Alcove Utah 42 Sa 791 See Andrew Delaney Site Utah 42 Sa 794 See Gravel House Utah 42 Sa 799 See Fable Valley Group Utah 42 Sa 799 See Fable Valley Group Utah 42 Sa 932 Utah 42 Sa 799 See Fable Valley Group Utah 42 Sa 993 Utah 42 Sa 993 Utah 42 Sa 991 See Parunuweap Knoll The Watchtower Widow's Ledge		
Utah 42 Ka 528 Utah 42 Ka 547  Utah 42 Ka 1076 Utah 42 Ka 1076 Utah 42 Sa 45 Utah 42 Sa 207 See Cave Du Pont Utah 42 Sa 219 See Sandy Site Utah 42 Sa 219 Utah 42 Sa 313 See Sange Park Utah 42 Sa 315 See Coyote Ridge Utah 42 Sa 315 See Coyote Ridge Utah 42 Sa 315 See The Watchtower Utah 42 Sa 350 Utah 42 Sa 350 Utah 42 Sa 363 See Lone Tree Dune Utah 42 Sa 364 See Loper Ruin See Coper Ruin See Sandy Site See The Watchtower Utah 42 Sa 363 See Lone Tree Dune See See The Watchtower Utah 42 Sa 364 See See Ridge See The Watchtower See Turkey House See See Turkey Hou		See The Observatory
Utah 42 Ka 1076   See Bonanza Dune		
Utah 42 Ka 11076 Utah 42 Ka 1168 See Cave Du Pont Utah 42 Sa 45 See Ridge Site Utah 42 Sa 207 See L-House Utah 42 Sa 219 See Sandy Site Utah 42 Sa 219 Utah 42 Sa 313 See Sage Park Utah 42 Sa 313 See Coyote Ridge Utah 42 Sa 315 See Coyote Ridge Utah 42 Sa 350 Vtah 42 Sa 350 Vtah 42 Sa 350 Vtah 42 Sa 363 See Lone Tree Dune Utah 42 Sa 364 See Loper Ruin See Steer Palace Utah 42 Sa 364 See Widow's Ledge Utah 42 Sa 635 See Mistake Alcove Utah 42 Sa 635 See Mistake Alcove See Rehab Center See Bernheimer Alcove See Andrew Delaney Site Utah 42 Sa 791 See Sandy Camp See Gravel House Utah 42 Sa 799 See Fable Valley Group Utah 42 Sa 799 See Fable Valley Group Utah 42 Sa 935 Utah 42 Sa 935 Utah 42 Sa 935 See Scorup Pasture Vtah 42 Sa 971 Vtah 42 Sa 971 Vtah 42 Sa 971 Vtah 42 Sa 975 See Parunuweap Knoll The Watchtower Widow's Ledge  * *		
Utah 42 Ka 1168 Utah 42 Sa 45 Utah 42 Sa 207 Utah 42 Sa 219 See L-House Utah 42 Sa 219 See Sandy Site  * * * * * * * * * * * * * * * * * *		
Utah 42 Sa 45 Utah 42 Sa 207 Utah 42 Sa 219 Utah 42 Sa 219 Utah 42 Sa 219 Utah 42 Sa 313 See Sandy Site  *  Utah 42 Sa 313 See Sage Park Utah 42 Sa 315 Utah 42 Sa 323 Utah 42 Sa 350 Utah 42 Sa 350 Utah 42 Sa 363 Utah 42 Sa 364 Utah 42 Sa 364 Utah 42 Sa 364 Utah 42 Sa 635 Utah 42 Sa 635 Utah 42 Sa 635 Utah 42 Sa 635 Utah 42 Sa 639 Utah 42 Sa 639 Utah 42 Sa 736 See Mistake Alcove Utah 42 Sa 736 See Brinheimer Alcove Utah 42 Sa 791 See Sandy Camp Utah 42 Sa 794 See Gravel House Utah 42 Sa 795 See Turkey House Utah 42 Sa 799 See Fable Valley Group Utah 42 Sa 932 Utah 42 Sa 935 Utah 42 Sa 935 Utah 42 Sa 935 Utah 42 Sa 971  *  *  *  *  *  *  *  *  *  *  *  *  *		
Utah 42 Sa 207 Utah 42 Sa 219 Utah 42 Sa 222 Utah 42 Sa 313 Utah 42 Sa 315 See Sage Park Utah 42 Sa 315 See Coyote Ridge Utah 42 Sa 315 See Coyote Ridge Utah 42 Sa 315 See Coyote Ridge Utah 42 Sa 350 Utah 42 Sa 352 Utah 42 Sa 352 Utah 42 Sa 363 See Lone Tree Dune Utah 42 Sa 363 See Lone Tree Dune Utah 42 Sa 364 See Loper Ruin Utah 42 Sa 633 See Widow's Ledge Utah 42 Sa 635 See Mistake Alcove Utah 42 Sa 635 See Mistake Alcove Utah 42 Sa 631 See Rehab Center Utah 42 Sa 791 See Andrew Delaney Site Utah 42 Sa 793 See Gravel House Utah 42 Sa 794 See Gravel House Utah 42 Sa 799 See Fable Valley Group Utah 42 Sa 799 See Baby Crib House Utah 42 Sa 935 Utah 42 Sa 935 Utah 42 Sa 971  * Utah 42 Sa 971 * Utah 42 Sa 1011 * Utah 42 Sa 1011 * The Watchtower Widow's Ledge  *  *  *  *  *  *  *  *  *  *  *  *  *		
Utah 42 Sa 219 Utah 42 Sa 222 Utah 42 Sa 313 Utah 42 Sa 315 Utah 42 Sa 315 Utah 42 Sa 315 See Coyote Ridge Utah 42 Sa 323 See The Watchtower Utah 42 Sa 350 Utah 42 Sa 363 Utah 42 Sa 364 Utah 42 Sa 364 Utah 42 Sa 364 Utah 42 Sa 368 Utah 42 Sa 635 Utah 42 Sa 635 Utah 42 Sa 681 Utah 42 Sa 681 See Widow's Ledge Utah 42 Sa 736 Utah 42 Sa 736 Utah 42 Sa 791 Utah 42 Sa 793 Utah 42 Sa 794 See Andrew Delaney Site Utah 42 Sa 795 See Turkey House Utah 42 Sa 799 See Fable Valley Group Utah 42 Sa 799 See Fable Valley Group Utah 42 Sa 932 Utah 42 Sa 935 Utah 42 Sa 935 Utah 42 Sa 971 See Scorup Pasture Utah 42 Sa 1010 See Parunuweap Knoll  The Watchtower Widow's Ledge  **		<del>-</del>
Utah 42 Sa 222 Utah 42 Sa 313 Utah 42 Sa 315 See Coyote Ridge Utah 42 Sa 323 Utah 42 Sa 323 Utah 42 Sa 350 Utah 42 Sa 350 Utah 42 Sa 363 Utah 42 Sa 363 Utah 42 Sa 364 Utah 42 Sa 364 See Loper Ruin Utah 42 Sa 454 See Steer Palace Utah 42 Sa 633 See Widow's Ledge Utah 42 Sa 635 See Mistake Alcove Utah 42 Sa 681 See Rehab Center Utah 42 Sa 736 See Bernheimer Alcove Utah 42 Sa 791 See Andrew Delaney Site Utah 42 Sa 793 See Gravel House Utah 42 Sa 794 See Gravel House Utah 42 Sa 799 See Fable Valley Group Utah 42 Sa 932 Utah 42 Sa 935 Utah 42 Sa 935 Utah 42 Sa 935 Utah 42 Sa 971 See Scorup Pasture Utah 42 Sa 1011 Utah 42 Sa 1011 Utah 42 Sa 1011 The Watchtower Widow's Ledge  **		
Utah 42       Sa 313       See Sage Park         Utah 42       Sa 315       See Coyote Ridge         Utah 42       Sa 350       *         Utah 42       Sa 352       *         Utah 42       Sa 363       See Lone Tree Dune         Utah 42       Sa 364       See Loper Ruin         Utah 42       Sa 633       See Widow's Ledge         Utah 42       Sa 635       See Mistake Alcove         Utah 42       Sa 635       See Mistake Alcove         Utah 42       Sa 736       See Bernheimer Alcove         Utah 42       Sa 791       See Andrew Delaney Site         Utah 42       Sa 791       See Sandy Camp         Utah 42       Sa 794       See Gravel House         Utah 42       Sa 795       See Turkey House         Utah 42       Sa 799       See Fable Valley Group         Utah 42       Sa 932       *         Utah 42       Sa 935       *         Utah 42       Sa 935       *         Utah 42       Sa 971       *         Utah 42       Sa 1010       See Scorup Pasture         Utah 42       Sa 1011       *         Utah 42       Sa 1011       *		
Utah 42 Sa 315 Utah 42 Sa 323 Utah 42 Sa 350 Utah 42 Sa 350 Utah 42 Sa 352 Utah 42 Sa 363 Utah 42 Sa 363 Utah 42 Sa 364 Utah 42 Sa 364 Utah 42 Sa 635 Utah 42 Sa 635 Utah 42 Sa 681 Utah 42 Sa 736 Utah 42 Sa 736 Utah 42 Sa 799 Utah 42 Sa 932 Utah 42 Sa 935 Utah 42 Sa 935 Utah 42 Sa 935 Utah 42 Sa 935 Utah 42 Sa 931 Utah 42 Sa 935 Utah 42 Sa 931 Utah 42 Sa 935 Utah 42 Sa 971 Utah 42 Sa 935 Utah 42 Sa 971 Utah 42 Sa 971  See Baby Crib House Utah 42 Sa 971 Utah 42 Sa 971  See Scorup Pasture Utah 42 Sa 1010  See Parunuweap Knoll  The Watchtower Widow's Ledge  * *		
Utah 42 Sa 323       See The Watchtower         Utah 42 Sa 350       *         Utah 42 Sa 352       *         Utah 42 Sa 363       See Lone Tree Dune         Utah 42 Sa 364       See Steer Palace         Utah 42 Sa 633       See Widow's Ledge         Utah 42 Sa 635       See Mistake Alcove         Utah 42 Sa 681       See Rehab Center         Utah 42 Sa 791       See Bernheimer Alcove         Utah 42 Sa 793       See Sandy Camp         Utah 42 Sa 794       See Gravel House         Utah 42 Sa 795       See Turkey House         Utah 42 Sa 799       See Fable Valley Group         Utah 42 Sa 932       *         Utah 42 Sa 935       *         Utah 42 Sa 971       *         Utah 42 Sa 971       See Fable Valley Group         Utah 42 Sa 935       *         Utah 42 Sa 971       *         Utah 42 Sa 1010       See Scorup Pasture         Utah 42 Sa 1011       *         Utah 42 Ws 36       *         Utah 42 Ws 200       See Parunuweap Knol1		•
Utah 42       Sa       350       *         Utah 42       Sa       352       *         Utah 42       Sa       363       See Lone Tree Dune         Utah 42       Sa       364       See Loper Ruin         Utah 42       Sa       454       See Steer Palace         Utah 42       Sa       633       See Widow's Ledge         Utah 42       Sa       635       See Mistake Alcove         Utah 42       Sa       681       See Rehab Center         Utah 42       Sa       736       See Bernheimer Alcove         Utah 42       Sa       791       See Andrew Delaney Site         Utah 42       Sa       793       See Gravel House         Utah 42       Sa       794       See Gravel House         Utah 42       Sa       799       See Fable Valley Group         Utah 42       Sa       808       See Baby Crib House         Utah 42       Sa       932       *         Utah 42       Sa       935       *         Utah 42       Sa       958       *         Utah 42       Sa       910       See Scorup Pasture         Utah 42       Sa       1011       * <td></td> <td>-</td>		-
Utah 42 Sa 352       *         Utah 42 Sa 363       See Lone Tree Dune         Utah 42 Sa 364       See Loper Ruin         Utah 42 Sa 454       See Steer Palace         Utah 42 Sa 633       See Widow's Ledge         Utah 42 Sa 635       See Mistake Alcove         Utah 42 Sa 736       See Rehab Center         Utah 42 Sa 791       See Bernheimer Alcove         Utah 42 Sa 793       See Sandy Camp         Utah 42 Sa 794       See Gravel House         Utah 42 Sa 795       See Turkey House         Utah 42 Sa 799       See Fable Valley Group         Utah 42 Sa 808       See Baby Crib House         Utah 42 Sa 932       *         Utah 42 Sa 935       *         Utah 42 Sa 971       *         Utah 42 Sa 1010       See Scorup Pasture         Utah 42 Sa 1011       *         Utah 42 Ws 36       *         Utah 42 Ws 36       *         Utah 42 Ws 200       See Parunuweap Knoll    The Watchtower  Widow's Ledge		
Utah 42       Sa 364       See Loper Ruin         Utah 42       Sa 454       See Steer Palace         Utah 42       Sa 633       See Widow's Ledge         Utah 42       Sa 635       See Mistake Alcove         Utah 42       Sa 681       See Rehab Center         Utah 42       Sa 736       See Bernheimer Alcove         Utah 42       Sa 791       See Andrew Delaney Site         Utah 42       Sa 793       See Sandy Camp         Utah 42       Sa 794       See Gravel House         Utah 42       Sa 795       See Turkey House         Utah 42       Sa 808       See Baby Crib House         Utah 42       Sa 932       *         Utah 42       Sa 935       *         Utah 42       Sa 971       *         Utah 42       Sa 971       *         Utah 42       Sa 1010       See Scorup Pasture         Utah 42       Sa 1011       *         Utah 42       Wa 36       *         Utah 42       Wa 200       See Parunuweap Knol1    The Watchtower  Widow's Ledge		
Utah 42 Sa 364       See Loper Ruin         Utah 42 Sa 454       See Steer Palace         Utah 42 Sa 633       See Widow's Ledge         Utah 42 Sa 635       See Mistake Alcove         Utah 42 Sa 736       See Rehab Center         Utah 42 Sa 791       See Andrew Delaney Site         Utah 42 Sa 793       See Sandy Camp         Utah 42 Sa 794       See Gravel House         Utah 42 Sa 795       See Turkey House         Utah 42 Sa 799       See Fable Valley Group         Utah 42 Sa 932       *         Utah 42 Sa 935       *         Utah 42 Sa 971       *         Utah 42 Sa 971       *         Utah 42 Sa 935       *         Utah 42 Sa 1010       See Scorup Pasture         Utah 42 Sa 1011       *         Utah 42 Ws 36       *         Utah 42 Ws 200       See Parunuweap Knol1          The Watchtower       *         Widow's Ledge       *		
Utah 42 Sa 454       See Steer Palace         Utah 42 Sa 633       See Widow's Ledge         Utah 42 Sa 635       See Mistake Alcove         Utah 42 Sa 681       See Rehab Center         Utah 42 Sa 736       See Bernheimer Alcove         Utah 42 Sa 791       See Andrew Delaney Site         Utah 42 Sa 793       See Gravel House         Utah 42 Sa 794       See Gravel House         Utah 42 Sa 795       See Turkey House         Utah 42 Sa 799       See Fable Valley Group         Utah 42 Sa 808       See Baby Crib House         Utah 42 Sa 932       *         Utah 42 Sa 935       *         Utah 42 Sa 971       *         Utah 42 Sa 1010       See Scorup Pasture         Utah 42 Sa 1011       *         Utah 42 Ws 36       *         Utah 42 Ws 200       See Parunuweap Knol1    The Watchtower  Widow's Ledge  *		
Utah 42 Sa 633       See Widow's Ledge         Utah 42 Sa 635       See Mistake Alcove         Utah 42 Sa 681       See Rehab Center         Utah 42 Sa 736       See Bernheimer Alcove         Utah 42 Sa 791       See Andrew Delaney Site         Utah 42 Sa 793       See Gravel House         Utah 42 Sa 795       See Gravel House         Utah 42 Sa 799       See Fable Valley Group         Utah 42 Sa 808       See Baby Crib House         Utah 42 Sa 932       *         Utah 42 Sa 935       *         Utah 42 Sa 971       *         Utah 42 Sa 1010       See Scorup Pasture         Utah 42 Sa 1011       *         Utah 42 Ws 36       *         Utah 42 Ws 200       See Parunuweap Knoll    The Watchtower  Widow's Ledge		•
Utah 42       Sa 635       See Mistake Alcove         Utah 42       Sa 681       See Rehab Center         Utah 42       Sa 736       See Bernheimer Alcove         Utah 42       Sa 791       See Andrew Delaney Site         Utah 42       Sa 793       See Sandy Camp         Utah 42       Sa 795       See Gravel House         Utah 42       Sa 799       See Fable Valley Group         Utah 42       Sa 808       See Baby Crib House         Utah 42       Sa 932       *         Utah 42       Sa 935       *         Utah 42       Sa 971       *         Utah 42       Sa 1010       See Scorup Pasture         Utah 42       Sa 1011       *         Utah 42       Ws 36       *         Utah 42       Ws 200       See Parunuweap Knoll    The Watchtower Widow's Ledge  *		
Utah 42       Sa 681       See Rehab Center         Utah 42       Sa 736       See Bernheimer Alcove         Utah 42       Sa 791       See Andrew Delaney Site         Utah 42       Sa 793       See Sandy Camp         Utah 42       Sa 794       See Gravel House         Utah 42       Sa 795       See Turkey House         Utah 42       Sa 799       See Fable Valley Group         Utah 42       Sa 932       *         Utah 42       Sa 935       *         Utah 42       Sa 935       *         Utah 42       Sa 971       *         Utah 42       Sa 1010       See Scorup Pasture         Utah 42       Sa 1011       *         Utah 42       Ws 200       See Parunuweap Knoll    The Watchtower  Widow's Ledge  *		_
Utah 42 Sa 736       See Bernheimer Alcove         Utah 42 Sa 791       See Andrew Delaney Site         Utah 42 Sa 793       See Sandy Camp         Utah 42 Sa 794       See Gravel House         Utah 42 Sa 795       See Turkey House         Utah 42 Sa 799       See Fable Valley Group         Utah 42 Sa 932       *         Utah 42 Sa 935       *         Utah 42 Sa 971       *         Utah 42 Sa 1010       See Scorup Pasture         Utah 42 Sa 1011       *         Utah 42 Ws 36       *         Utah 42 Ws 200       See Parunuweap Knoll          The Watchtower       *         Widow's Ledge       *		
Utah 42 Sa 791       See Andrew Delaney Site         Utah 42 Sa 793       See Sandy Camp         Utah 42 Sa 794       See Gravel House         Utah 42 Sa 795       See Turkey House         Utah 42 Sa 808       See Baby Crib House         Utah 42 Sa 932       *         Utah 42 Sa 935       *         Utah 42 Sa 971       *         Utah 42 Sa 1010       See Scorup Pasture         Utah 42 Ws 36       *         Utah 42 Ws 200       See Parunuweap Knoll		_
Utah 42 Sa 793       See Sandy Camp         Utah 42 Sa 794       See Gravel House         Utah 42 Sa 795       See Turkey House         Utah 42 Sa 799       See Fable Valley Group         Utah 42 Sa 808       See Baby Crib House         Utah 42 Sa 932       *         Utah 42 Sa 935       *         Utah 42 Sa 971       *         Utah 42 Sa 1010       See Scorup Pasture         Utah 42 Sa 1011       *         Utah 42 Ws 36       *         Utah 42 Ws 200       See Parunuweap Knoll		
Utah 42 Sa 794       See Gravel House         Utah 42 Sa 795       See Turkey House         Utah 42 Sa 799       See Fable Valley Group         Utah 42 Sa 808       See Baby Crib House         Utah 42 Sa 932       *         Utah 42 Sa 935       *         Utah 42 Sa 971       *         Utah 42 Sa 1010       See Scorup Pasture         Utah 42 Sa 1011       *         Utah 42 Ws 36       *         Utah 42 Ws 200       See Parunuweap Knoll		•
Utah 42 Sa 795       See Turkey House         Utah 42 Sa 808       See Baby Crib House         Utah 42 Sa 932       *         Utah 42 Sa 935       *         Utah 42 Sa 958       *         Utah 42 Sa 971       *         Utah 42 Sa 1010       See Scorup Pasture         Utah 42 Sa 1011       *         Utah 42 Ws 36       *         Utah 42 Ws 200       See Parunuweap Knoll         The Watchtower       *         Widow's Ledge       *		· •
Utah 42 Sa 799       See Fable Valley Group         Utah 42 Sa 808       See Baby Crib House         Utah 42 Sa 932       *         Utah 42 Sa 935       *         Utah 42 Sa 958       *         Utah 42 Sa 971       *         Utah 42 Sa 1010       See Scorup Pasture         Utah 42 Sa 1011       *         Utah 42 Ws 36       *         Utah 42 Ws 200       See Parunuweap Knoll         The Watchtower       *         Widow's Ledge       *	Utah 42 Sa 795	
Utah 42 Sa 808       See Baby Crib House         Utah 42 Sa 932       *         Utah 42 Sa 935       *         Utah 42 Sa 958       *         Utah 42 Sa 971       *         Utah 42 Sa 1010       See Scorup Pasture         Utah 42 Sa 1011       *         Utah 42 Ws 36       *         Utah 42 Ws 200       See Parunuweap Knoll         The Watchtower       *         Widow's Ledge       *	Utah 42 Sa 799	
Utah 42 Sa 932       *         Utah 42 Sa 935       *         Utah 42 Sa 958       *         Utah 42 Sa 971       *         Utah 42 Sa 1010       See Scorup Pasture         Utah 42 Sa 1011       *         Utah 42 Ws 36       *         Utah 42 Ws 200       See Parunuweap Knoll         The Watchtower       *         Widow's Ledge       *	Utah 42 Sa 808	
Utah 42 Sa 958       *         Utah 42 Sa 971       *         Utah 42 Sa 1010       See Scorup Pasture         Utah 42 Sa 1011       *         Utah 42 Ws 36       *         Utah 42 Ws 200       See Parunuweap Knoll         The Watchtower       *         Widow's Ledge       *	Utah 42 Sa 932	<u>-</u>
Utah 42 Sa 971       *         Utah 42 Sa 1010       See Scorup Pasture         Utah 42 Sa 1011       *         Utah 42 Ws 36       *         Utah 42 Ws 200       See Parunuweap Knoll         The Watchtower       *         Widow's Ledge       *	Utah 42 Sa 935	*
Utah 42 Sa 1010  Utah 42 Sa 1011  Utah 42 Ws 36  Utah 42 Ws 200  See Scorup Pasture  *  Vidah 42 Ws 36  Utah 42 Ws 200  See Parunuweap Knoll  The Watchtower  Widow's Ledge  *	Utah 42 Sa 958	*
Utah 42 Sa 1011		*
Utah 42 Ws 36 Utah 42 Ws 200 See Parunuweap Knoll The Watchtower Widow's Ledge  *	Utah 42 Sa 1010	See Scorup Pasture
Utah 42 Ws 200 See Parunuweap Knoll  The Watchtower * Widow's Ledge *		*
The Watchtower * Widow's Ledge *		*
Widow's Ledge *	Utah 42 Ws 200	See Parunuweap Knoll
The state of the s		*
Wilson Ruine Con Monument Duine		
witson kuths See monument kuths	Wilson Ruins	See Monument Ruins

# INDEX OF CROSS-REFERENCE, continued

Zion National Park ZNP-2
Zion National Park ZNP-3
Zion National Park ZNP-21

ASM - Arizona State Museum site survey

GP - Gila Pueblo site survey

LA - Laboratory of Anthropology (now Museum of New Mexico) site survey

MNA - Museum of Northern Arizona site survey

NA - Museum of Northern Arizona site survey

#### INTRODUCTION

The Laboratory of Tree-Ring Research has been serving as a repository for archaeological wood and charcoal specimens since 1916 when A. E. Douglass began seeking prehistoric wood in an effort to extend his modern ring chronologies into the past. While his primary interest was in compiling an extensive dendroclimatic record to facilitate long range weather prediction studies, the collection and eventual dating of hundreds of pieces of prehistoric wood was of inestimable value to archaeologists.

Dendrochronology provides the most precise prehistoric temporal control in the world. Determination of the cutting date of artifactual and architectural materials made of wood is of the greatest importance to culture historians. At the present time Southwestern archaeologists have over 2000 years of continuous records. From a beginning of an initial group of relatively few crossdated beams from the southwestern United States, detailed regional records have been compiled for most of this area and parallel studies are being or have been developed in the Arctic, the Great Plains, California, Mexico, Europe, and western Asia.

Douglass acquired more than 10,000 laboratory specimens during a 45-year period. Small groups of dates derived by him and his staff appeared at intervals in diverse publications, most of them in the <u>Tree-Ring Bulletin</u>. Then, in 1951, Terah L. Smiley reviewed the existing collection and published a summary of reliable sites and dates. This was a major advancement of the state of knowledge and has been the standard reference in the field.

By the beginning of the present decade it had become apparent that a new evaluation of archaeological specimens was necessary. A vast number of additional specimens had been collected and many new and better study techniques had been developed. In addition, at various times over the years, other institutions that maintained collections of dendrochronological materials had turned them over to the Laboratory of Tree-Ring Research for preservation and study. The original Douglass collection has been augmented by the acquisition of collections from Gila Pueblo, the Laboratory of Anthropology at Santa Fe, and the Museum of Northern Arizona. The aggregate group now numbers about 100,000 specimens and the time seems right to attempt an up-to-date synthesis of archaeological tree-ring dating.

#### THE CURRENT PROJECT

In July 1963, the Laboratory of Tree-Ring Research received a National Science Foundation grant to cover the costs involved in reassessing and reworking all of the specimens in its collection. This study has been productive beyond expectations and renewal grants were received in July of 1965 and 1968 to carry this work to completion.

The development of more sophisticated techniques of sample preparation, analysis, and interpretation has now made it possible to achieve a high level of efficiency in the production of dates. The current project involves a systematic restudy of pertinent parts of the collection with the basic aims of: (1) checking past work, (2) obtaining as many new dates as possible, (3) extracting the chronological parameters necessary for prehistoric climatic interpretation, and (4) organizing the resultant data. To this end a series of publications presenting a summary of the available information about the sites and the derived dendrochronological information is being produced. This paper, Tree-Ring Dates from Utah S-W:

Southern Utah Area, is the sixth of these. A complete list of titles in this series appears on the inside of the back cover. Specialized chronological data of interest to dendrochronologists, such as standardized indices and plotted growth curves will appear at intervals in the Tree-Ring Bulletin.

This series should be of great importance to Southwestern archaeologists. With all prehistoric materials checked for provenience, dating, and possible duplication, the available dendrochronological controls for each site are exactly determined. The provenience of dated specimens within a site and the temporal ordering of sites within a geographic area are presented as precisely as possible. In most cases, existing published dates from individual sites have been corroborated; a few have been changed. In many cases, new dates have been obtained for these units which serve to augment the range and detail of chronological control. In addition, many specimens from new sites have been dated. Some of these are products of recent excavations; others, whose characteristics presented various procedural problems in the past, are now datable because of the knowledge derived from an intensive dendrochronological study of the geographic and temporal units involved.

These new data are translatable into the finest of prehistoric temporal controls. For example, the chronological data from the various quadrangles, largely derived from short occupancy sites with a localized geographic distribution, present an unequaled opportunity for studies of cultural attributes and change. Ceramic and architectural development, settlement patterns, population movements, demographic estimates, and numerous other studies can be undertaken with a precision previously impossible. The information derived by this project will be instrumental in any future synthesis of Southwestern archaeology.

#### ORGANIZATION OF RESEARCH

At the beginning of this project a procedural decision was made to organize the material on an areal basis with the archaeological site as the basic unit of study and to group the sites into arbitrary regional units which would allow thorough intensive analyses. The sites have been studied individually, and as a group, by comparing all the sites within a quadrangle. The quadrangles, which correspond to those established by the Survey system of the Arizona State Museum (Wasley 1964), encompass 1 degree of longitude and 1 degree of latitude. This grouping has allowed

the building of firm regional tree-ring chronologies and has resulted in increased understanding of local ring variation which in turn has permitted more dating of individual specimens.

## PRESENTATION OF DATA

Although the Laboratory's records include all archaeological sites from which tree-ring specimens have been collected, data are presented in this report only for sites with dated specimens. However, both dated and undated sites are shown in Figs. 1-2 and listed in the Table of Contents on page iii. The information available to the Laboratory on the dated sites is very uneven. In the past 40 years, many tree-ring specimens were collected for the primary purpose of chronology building and, as a consequence, the archaeological characteristics of the collection site were frequently recorded only in general terms. In some cases, the location of the site has been lost as a result of incomplete records or as a result of acceptance of specimens for chronology purposes without the details of archaeological provenience. Some sites have been placed in quadrangles only by inference on the part of the present staff and may, in fact, belong to a different area entirely. However, every effort has been made to obtain as much information as possible.

In a limited number of cases, specimens for which records exist have not been identified in the collections. The problems thus created are not great, as these specimens are usually only a few of many from a site. If they were previously dated, however, they are <u>not</u> so considered in this report. Occasionally, the lost specimens represent the total collection from a site and, as a consequence, the site does not appear in the reports. No such instances occur in Utah S-W.

To summarize the data presented, charts have been prepared (Figs. 3-4) to represent the sequence of dated sites and structures. The components are ranked from late to early according to the latest outside dates only and the charts are not intended to be used to chronologically position the listed sites. Temporal placement of sites must depend upon careful assessment of both archaeological and dendrochronological evidence.

The following notes help to explain the categories used in the presentation of data:

<u>Site</u>: The Laboratory has chosen, often arbitrarily, what it believes to be the most common designation of a site.

Alternate name and number: Many sites have been known by various names in the literature or in local usage. Many sites also carry two or more institutional designations. In this category, an attempt has been made to list all such alternates that have been applied to the site.

<u>Location</u>: Sites are located on maps (Figs. 1-2) as well as by a brief descriptive note. In some cases, the Laboratory records give more precise locations, particularly for recently excavated sites, but for the purposes

of this report the location given was deemed sufficient. Some sites are presented with only approximate locations.

<u>Description</u>: Information about the site is taken from published reports and readily available knowledge. No exhaustive search to obtain unpublished notes was made.

<u>Source of Collection</u>: The individual and/or institution, and the date of collection are listed to enable readers to assess the provenience data.

<u>References</u>: All known published sources for archaeological data pertaining to the site (Site Description) and the sources for previous publication of dates (Published Dates) from the site are given.

<u>Dates</u>: The dates are presented in chronological sequence and by provenience subgroupings when known. Catalogue numbers are given for future reference and specific identification of the dated specimens.  $\underline{GP}$  indicates a Gila Pueblo catalogue number,  $\underline{F}$  indicates a Museum of Northern Arizona catalogue number, and  $\underline{RG}$  indicates a Laboratory of Anthropology catalogue number. All other numbers were assigned by the Laboratory of Tree-Ring Research. Every effort has been made during analysis to eliminate duplication of dates derived from the same piece of original wood. The identification of duplication has been done solely on ring characteristics except in cases where the provenience data specify duplication or for pieces that obviously fit together. The latter case is prevalent in large ruins that were sampled by more than one institution. In all cases of duplication, only one date appears in the list and the catalogue number is that of the best chronological piece.

<u>Comment</u>: The comments are based on the tree-ring evidence. A more sophisticated interpretation of the dates is reserved for the archaeologist who is analyzing the site as a whole.

## EXPLANATION OF SYMBOLS

The symbols used with the inside date are:

year - no pith ring present

- p pith ring present
- fp the curvature of the inside ring indicates that it is far from the pith
- +p pith ring present, but due to the difficult nature of the ring series near the center of the specimen, an exact date cannot be assigned to it. The date is obtained by counting back from the earliest dated ring.
- the innermost ring is not the pith ring and an absolute date cannot be assigned to it. A ring count is involved.

The symbols used with the outside date are:

- B bark present
- G beetle galleries are present on the surface of the specimen
- a characteristic surface patination and smoothness, which develops on beams stripped of bark, is present
- the outermost ring is continuous around the full circumference of the specimen. This symbol is used only if a full section is present.
- less than a full section is present, but the outermost ring is continuous around available circumference
- a subjective judgment that, although there is no direct evidence of the true outside on the specimen, the date is within a very few years of being a cutting date
- vv there is no way of estimating how far the last ring is from the true outside
- one or more rings may be missing near the end of the ring series whose presence or absence cannot be determined because the specimen does not extend far enough to provide an adequate check
- a ring count is necessary due to the fact that beyond a certain point the specimen could not be dated

The symbols B, G, L, c and r indicate cutting dates in order of decreasing confidence, unless a + or + + is also present.

The symbols L, G, and B may be used in any combination with each other or with the other symbols except v and vv. The r and c symbols are mutually exclusive, but may be used with L, G, B, + and ++. The v and vv are also mutually exclusive and may be used with the + and ++. The + and ++ are mutually exclusive but may be used in combination with all the other symbols.

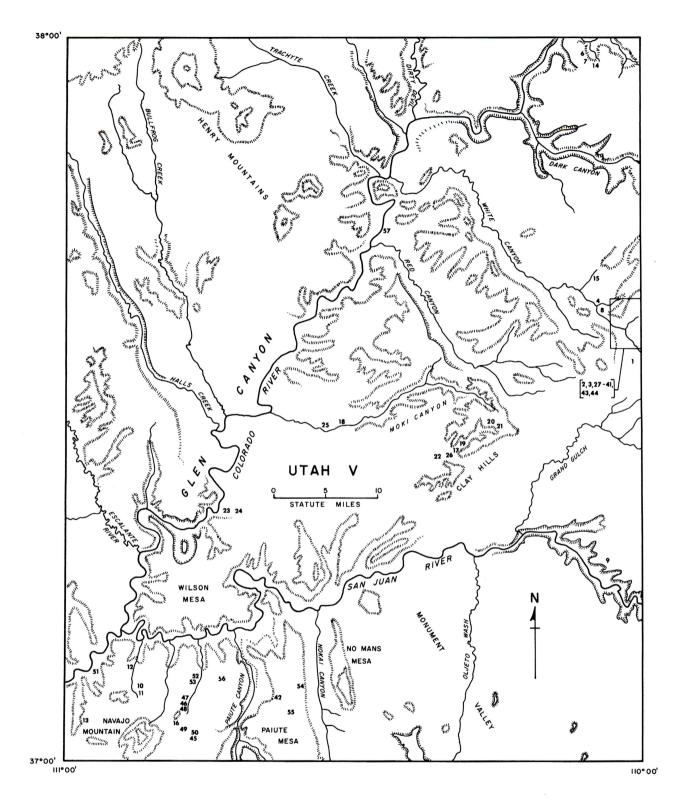


Figure 1 Location of Sites in Utah V

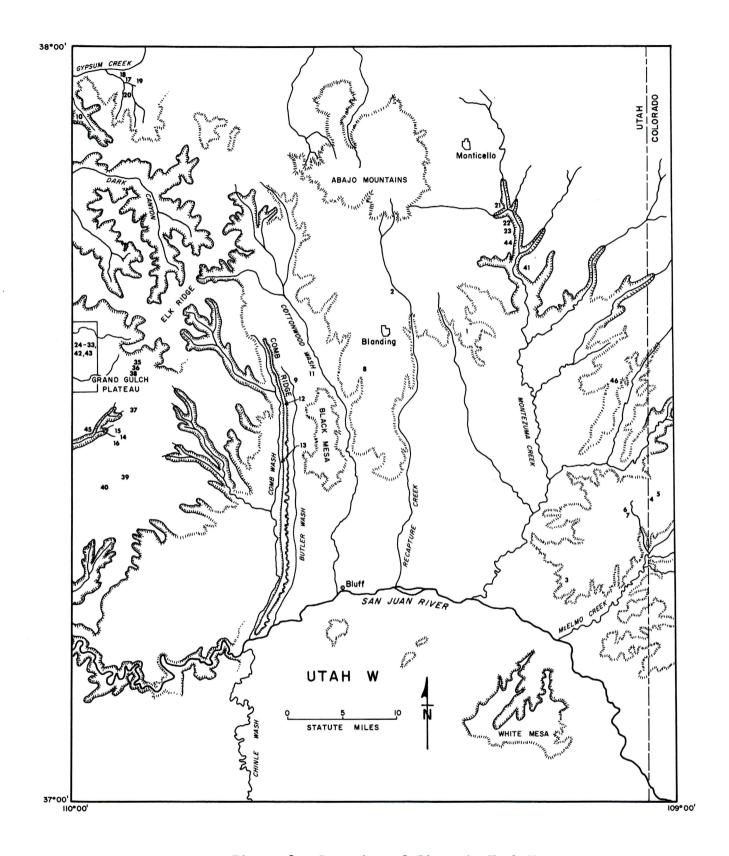


Figure 2 Location of Sites in Utah W

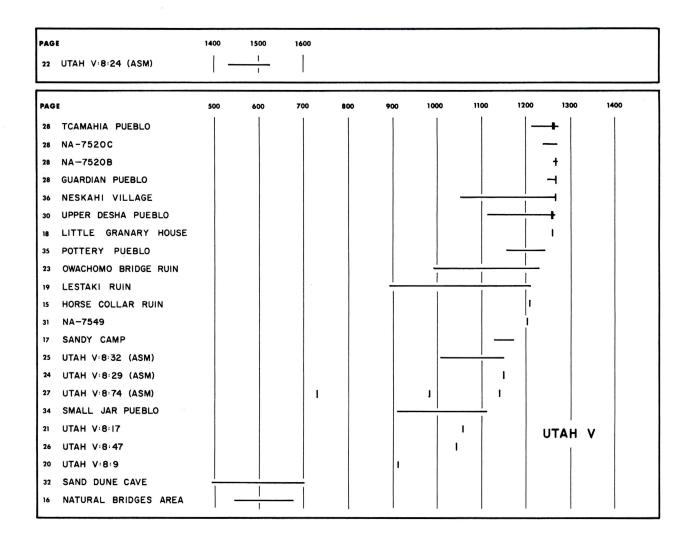


Figure 3 Sequence of Chronological Components in Utah V.
Horizontal lines indicate range of outside dates.
Narrow vertical lines indicate single outside dates.
Wide vertical bars indicate substantial clusters of dates in relation to total range and number of dates.

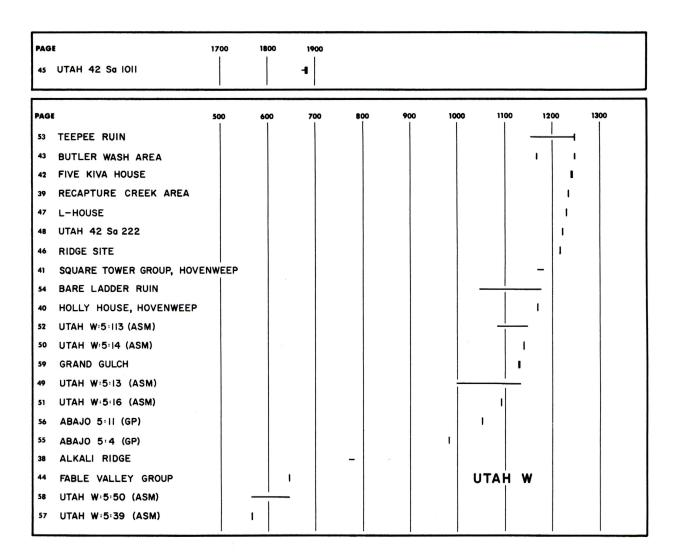


Figure 4 Sequence of Chronological Components in Utah W.
Horizontal lines indicate range of outside dates.
Narrow vertical lines indicate single outside dates.
Wide vertical bars indicate substantial clusters of dates in relation to total range and number of dates.

#### TREE-RING DATES FROM ARCHAEOLOGICAL SITES

# Parunuweap Knoll

MAP REFERENCE: S-1

ALTERNATE NAME/NUMBER: Utah 42 Ws 200

#### LOCATION:

This site is near the western boundary of Zion National Park, Utah. It is on the left bank of the south fork of the Virgin River about one mile upstream from the confluence of the south and the north forks.

# **DESCRIPTION:**

Parunuweap Knoll consisted of a lineal arrangement of 13 circular, semisubterranean, slab-sided storage cists with no evidence of dwelling units. A single isolated cist was found some distance away. The Virgin Series ceramic assemblage suggested a placement of A.D. 750 to 900 for the site.

#### SOURCE OF COLLECTION:

A single specimen was collected during excavation in 1962-63 by the University of Utah.

#### **REFERENCES:**

Site Description: Aikens 1965

Published Dates: None

#### DATES:

No provenience

UUM-101 480p - 691vv

#### COMMENT:

The single non-cutting date does not allow specific placement of Parunuweap Knoll, but it is interesting that, allowing for ring loss, the date is close to range estimated on the basis of ceramics.

#### Cave du Pont

MAP REFERENCE: T-1

ALTERNATE NAME/NUMBER: NA 5374, Utah 42 Ka 1168

## LOCATION:

Cave du Pont is about eight miles northwest of Kanab, Kane County, Utah. It lies on the east side of Cave Lakes Canyon, a tributary of Three Lakes Canyon and of Kanab Creek.

## **DESCRIPTION:**

The site is pure Basketmaker II with 31 slab-sided storage cists, many burials both within cists and some without, and a wealth of perishable materials.

#### SOURCE OF COLLECTION:

Five specimens were collected by J. L. Nusbaum in 1936. These had been cached in the cave since his excavations in 1920. Additional specimens were obtained by William J. Robinson and Jeffrey S. Dean for the Laboratory of Tree-Ring Research in 1966.

#### **REFERENCES:**

Site Description: Nusbaum 1922

Published Dates: Smiley 1951; Stallings 1941

#### DATES:

None

## COMMENT:

The reanalysis of the collection from Cave du Pont failed to verify the original dating of a single specimen at A.D. 217. As a result of this, the cave was again collected in hopes of finding datable material to substantiate the date derived by Stallings. This effort also failed. Although it is possible to understand why the specimen was dated by Stallings, the nature of the cross-dating does not conform to present standards and the date must be discarded.

#### Coombs Site

MAP REFERENCE: U-1

ALTERNATE NAME/NUMBER: Utah 42 Ga 34, Site 1 (Morss)

## LOCATION:

The Coombs Site is located at the northern edge of the community of Boulder in Garfield County, Utah. It lies on the southern flanks of the Aquarius Plateau and a short distance east of Boulder Creek, a tributary of the Escalante River.

# **DESCRIPTION:**

This is a large village site with 83 excavated structures including 37 surface dwellings of jacal or jacal and masonry, 10 pithouses, and 35 storage units. The ceramic assemblage indicated a basic Kayenta Branch affiliation of late Pueblo II - early Pueblo III times.

## SOURCE OF COLLECTION:

Excavations in 1958 and 1959 by the University of Utah as part of the Upper Colorado River Basin Salvage Program and under the direction of Robert H. Lister.

## **REFERENCES:**

Site Description: Lister 1959; Lister, Ambler, and Lister 1960;

Lister and Lister 1961; Morss 1931

Published Dates: None

#### DATES:

Pithouse (F-88)	Surface Str	ucture	(U-shaped)
COO-13-2 1041p - 1165+vv	COO-7	1054p	- 1159+vv
Pithouse (F-117)	Pithouses		
COO-18-1 1049 - 1169+vv	COO-8-2 COO-17-1	941p 1056	- 1129v - 1135v
Surface Structure (L-shaped)	COO-8-1 COO-8-3		- 1142vv - 1164+vv
COO-15-1 1068p - 1160+B			

# Coombs Site, continued

# COMMENT:

There are, unfortunately, few dates from the Coombs Site in relation to the size of the village. However, the dating of all the structures listed indicates construction activity in the A.D. 1160's or shortly thereafter. This agrees fairly well with similar architectural and ceramic assemblages in the central Kayenta area.

#### Utah 42 Ka 547

MAP REFERENCE: U-8

ALTERNATE NAME/NUMBER: None known

# LOCATION:

This site is located at the head of a canyon on the west side of the Kaiparowits Plateau about 30 airline miles southeast of Escalante, Garfield County, Utah. The Plateau lies mainly in Kane County and stretches northwestward from near the Colorado River.

## **DESCRIPTION:**

Utah 42 Ka 547 is a shelter with perhaps seven masonry storage structures, both circular and rectangular.

## SOURCE OF COLLECTION:

A single specimen was obtained in 1961 during survey by the University of Utah under the direction of Melvin C. Aikens. The survey was part of the Upper Colorado River Basin Salvage Program.

# **REFERENCES:**

Site Description: Fowler and Aikens 1963

Published Dates: None

#### DATES:

No provenience

UUM-85 1050p - 1189v

# **COMMENT:**

Specific time placement of this site is not possible with only a single non-cutting date.

#### Horse Collar Ruin

MAP REFERENCE: V-2

ALTERNATE NAME/NUMBER: NA 3317, Site 8 (Steen), Utah V:8:45 (ASM)

## LOCATION:

The Horse Collar Ruin is on the right bank of White Canyon about 1.12 miles upstream from the confluence of White Canyon and Armstrong Canyon in Natural Bridges National Monument, San Juan County, Utah.

# **DESCRIPTION:**

This is a masonry cliff dwelling built in two parts. There are approximately 13 rooms with two circular kivas. One of the latter has retained a roof that rests on logs imbedded on the top of the masonry walls.

# SOURCE OF COLLECTION:

The tree-ring material was collected in 1960 and 1961 by Philip M. Hobler during survey for the National Park Service.

#### **REFERENCES:**

Site Description: Pierson 1957; Steen 1937

Published Dates: None

#### DATES:

Roofed Kiva

NBR-38 788p - 1208+vv

## COMMENT:

This single date would tend to confirm the Pueblo III occupation of the Horse Collar Ruin.

#### Natural Bridges Area

MAP REFERENCE: V-3

ALTERNATE NAME/NUMBER: None known

## LOCATION:

This site is known only as being two miles north and east of White Canyon and is possibly in either Cheesebox or Hideout Canyons, San Juan County, Utah.

# **DESCRIPTION:**

No description of the site is available other than the statement that it is a "cliff house."

#### SOURCE OF COLLECTION:

The specimens were collected by David W. Rial during reconnaissance for the Carnegie Museum in 1945.

## REFERENCES:

Site Description: possibly in Sharrock and Keane 1962

Published Dates: Schulman 1950; Smiley 1951

## DATES:

No provenience

DWR-3a 448 - 543+vv DWR-3b 544 - 676vv

#### COMMENT:

Lacking knowledge of the site characteristics, no assessment can be made of these dates.

# Sandy Camp

MAP REFERENCE: V-7

ALTERNATE NAME/NUMBER: Utah 42 Sa 793

## LOCATION:

The site is on the right bank of John Palmer Canyon, approximately 1.3 miles upstream from its mouth. This canyon is a short left-bank tributary of the Colorado River that enters the river about 15 miles downstream from the junction of the Colorado and the Green Rivers.

#### DESCRIPTION:

Sandy Camp consists of masonry structures in an alcove above the canyon floor.

#### SOURCE OF COLLECTION:

Tree-ring material was collected by David W. Rial during survey for the Carnegie Museum and sent to Gila Pueblo in 1947.

# **REFERENCES:**

Site Description: Sharrock and Keane 1962

Published Dates: Sharrock and Keane 1962

# DATES:

House Roof Kiva Roof

GP-6017 1027p - 1127v GP-6018 1071p - 1173v

#### COMMENT:

No further comment is possible regarding these dates.

#### Little Granary House

MAP REFERENCE: V-16

ALTERNATE NAME/NUMBER: NA 4083, NA 4209, PE 7 (Adams)

## LOCATION:

Little Granary House is located on the flanks of Little Navajo Mountain in extreme southern San Juan County, Utah. It is perhaps four miles northeast of the summit of Navajo Mountain and four miles north of the Utah - Arizona state boundary.

## DESCRIPTION:

This is a small Pueblo III site of two living rooms and five granaries.

## SOURCE OF COLLECTION:

Specimens were collected during excavation in 1930 by the Van Bergen - Los Angeles County Museum Expedition under the direction of Arthur Woodward.

# **REFERENCES:**

Site Description: None

Published Dates: Douglass 1938; Smiley 1951

## DATES:

No provenience

F-331 1162p - 1262r

## **COMMENT:**

The single cutting date agrees well with the late Pueblo III placement based on architecture and ceramics.

#### Lestaki Ruin

MAP REFERENCE: V-27

ALTERNATE NAME/NUMBER: Utah V:8:4 (ASM)

#### LOCATION:

The Lestaki Ruin is located on the right bank of White Canyon, approximately 1.75 miles upstream from the confluence of White and Armstrong Canyons in Natural Bridges National Monument, San Juan County, Utah.

#### **DESCRIPTION:**

This is a small rockshelter site with two rooms and an aboveground kiva. The ceramic affiliation is basically Mesa Verde.

## SOURCE OF COLLECTION:

The specimens were collected by Philip M. Hobler in 1961 during survey for the National Park Service.

#### **REFERENCES:**

Site Description: None

Published Dates: None

#### DATES:

Kiva

NBR-51 685p - 891++vv NBR-49 887p - 1053v NBR-50 1046p - 1211++G

## COMMENT:

It is evident that the two earlier logs used in the kiva were either reused or suffered from extensive ring loss from erosion. The late date may approximate the time of construction, although it provides only a base date due to the ring count on the outside.

#### Utah V:8:9 (ASM)

MAP REFERENCE: V-29

ALTERNATE NAME/NUMBER: None known

# LOCATION:

This site is on the left bank of Armstrong Canyon, about 1/4 mile upstream from the confluence of White and Armstrong Canyons in Natural Bridges National Monument, San Juan County, Utah.

# **DESCRIPTION:**

Utah V:8:9 (ASM) is a small rockshelter with two rooms and a number of storage pits formed by shallow excavations. The cultural affiliation was not determined.

## SOURCE OF COLLECTION:

A single specimen was collected in 1962 by Philip M. Hobler during survey for the National Park Service.

# REFERENCES:

Site Description: None

Published Dates: None

#### DATES:

Cist 1

NBR-2 856p - 909v

# COMMENT:

No reasonable comment can be made based on this single date.

## Utah V:8:17 (ASM)

MAP REFERENCE: V-33

ALTERNATE NAME/NUMBER: None known

## LOCATION:

Utah V:8:17 (ASM) is on the left bank of Armstrong Canyon, about 3/4 mile upstream from the confluence of White and Armstrong Canyons in Natural Bridges National Monument, San Juan County, Utah.

## **DESCRIPTION:**

This is another small rockshelter with a storage structure built of vertical slabs. The cultural affiliation was not determined.

# SOURCE OF COLLECTION:

Tree-ring material was collected in 1961 by Philip M. Hobler during survey for the National Park Service.

# REFERENCES:

Site Description: None

Published Dates: None

# DATES:

Loose log

NBR-4 853p - 1057++v

# COMMENT:

No comment is possible based on this single, non-cutting, date.

#### Utah V:8:24 (ASM)

MAP REFERENCE: V-36

ALTERNATE NAME/NUMBER: None known

#### LOCATION:

This site is on the left bank of Armstrong Canyon, overlooking the confluence of White and Armstrong Canyons in Natural Bridges National Monument, San Juan County, Utah.

## **DESCRIPTION:**

This is a rockshelter with the adobe stubs of two rooms and red pictographs on the walls. It was believed to be Basketmaker II in time.

## SOURCE OF COLLECTION:

Philip M. Hobler collected tree-ring material in 1961 during survey for the National Park Service.

# **REFERENCES:**

Site Description: None

Published Dates: None

#### DATES:

Loose logs

NBR-34 1181p - 1433++vv NBR-35 1169p - 1528++vv

#### COMMENT:

Two alternative explanations come to mind immediately. The dated logs may be unrelated to the archaeological manifestation through later intrusion or may indeed relate to the archaeology, thus eliminating Basketmaker II responsibility for the occupation of the rockshelter. Whether either of these choices, or yet another, is correct cannot be ascertained by the tree-ring dates.

#### Owachomo Bridge Ruin

MAP REFERENCE: V-37

ALTERNATE NAME/NUMBER: Utah V:8:25 (ASM)

#### LOCATION:

The Owachomo Bridge Ruin is located near the natural bridge of the same name in Armstrong Canyon, approximately 1.5 miles upstream from the confluence of White and Armstrong Canyons in Natural Bridges National Monument, San Juan County, Utah.

## **DESCRIPTION:**

This site is in a rockshelter and has 8-12 rectangular rooms of stone masonry. It has been assigned a Mesa Verde Pueblo III affiliation.

#### SOURCE OF COLLECTION:

MDD CO

Specimens were collected by Philip M. Hobler in 1961 during survey for the National Park Service.

#### REFERENCES:

Site Description: Pierson 1957

Published Dates: None

#### DATES:

rog wall	N	o provenie	ence

001.1.--

NDK-00	/40 <u>+</u> p	_	991 <del>11</del> 0
NBR-69	900+	-	1082 <del>v</del> v
NBR-67	887+p	_	1230++G

7401-

#### COMMENT:

Only the latest date would seem to approximate the time of construction of the site. The others are either reused beams or have suffered extensive ring loss.

NBR-72

948

- 1115vv

### Utah V:8:29 (ASM)

MAP REFERENCE: V-38

ALTERNATE NAME/NUMBER: None known

#### LOCATION:

This ruin is on the right bank of Armstrong Canyon, approximately 2.5 miles upstream from the confluence of White and Armstrong Canyons in Natural Bridges National Monument, San Juan County, Utah.

### **DESCRIPTION:**

Utah V:8:29 (ASM) is a large cliff dwelling with 27 rooms and a defensive wall in back. The ceramic assemblage indicates an early Pueblo III placement of Mesa Verde tradition.

### SOURCE OF COLLECTION:

Philip M. Hobler collected a single specimen in 1961 during survey for the National Park Service.

# **REFERENCES:**

Site Description: None

Published Dates: None

#### DATES:

Room B

NBR-10 825p - 1149++v

#### **COMMENT:**

The single date cannot be further interpreted.

# Utah V:8:32 (ASM)

MAP REFERENCE: V-39

ALTERNATE NAME/NUMBER: None known

### LOCATION:

This ruin is on the left bank of Armstrong Canyon, about 2.25 miles upstream from the confluence of White and Armstrong Canyons in Natural Bridges National Monument, San Juan County, Utah.

## **DESCRIPTION:**

Utah V:8:32 (ASM) is a small site in a rockshelter with a single rectangular log and masonry room. The pottery is Mesa Verde tradition of Pueblo III time.

### SOURCE OF COLLECTION:

Tree-ring material was collected by Philip M. Hobler in 1961 during survey for the National Park Service.

### **REFERENCES:**

Site Description: None

Published Dates: None

### DATES:

Log-masonry wall

NBR-26 678p - 1007++v NBR-28 834p - 1129v NBR-27 1004p - 1149+v

### COMMENT:

None of the dates agree with the ceramic placement of the site. Either reuse or ring loss could be involved.

### Utah V:8:47 (ASM)

MAP REFERENCE: V-43

ALTERNATE NAME/NUMBER: None known

### LOCATION:

Utah V:8:47 (ASM) is on the right bank of a left-bank tributary of White Canyon that joins the main canyon about one mile upstream from the confluence of White and Armstrong Canyons in Natural Bridges National Monument, San Juan County, Utah.

#### DESCRIPTION:

This ruin is in a rockshelter and has seven rectangular rooms of masonry and jacal. There is also a possible kiva. The ceramic assemblage suggest a placement from late Pueblo II to early Pueblo III.

### SOURCE OF COLLECTION:

The specimen was collected by Philip M. Hobler in 1961 during survey for the National Park Service.

### **REFERENCES:**

Site Description: None

Published Dates: None

#### DATES:

Room 3

NBR-16 843p - 1041++vv

### **COMMENT:**

No meaningful comment can be based on a single, non-cutting, date.

#### Utah V:8:74 (ASM)

MAP REFERENCE: V-44

ALTERNATE NAME/NUMBER: None known

### LOCATION:

This site is near the head of a left-bank tributary of Deer Canyon which enters White Canyon from the north approximately 1.25 miles upstream from the confluence of White and Armstrong Canyons in Natural Bridges National Monument in San Juan County, Utah.

### **DESCRIPTION:**

The site is a rockshelter with thin non-ceramic trash, presumed to be Basketmaker II in nature.

### SOURCE OF COLLECTION:

Philip M. Hobler collected a few loose logs in 1961 during a survey for the National Park Service.

### **REFERENCES:**

Site Description: None

Published Dates: None

#### DATES:

Loose logs

NBR-52 462 - 729++vv NBR-54 674 - 979++vv NBR-53 896+p - 1140+vv

#### COMMENT:

These dates obviously do not relate to the Basketmaker II horizon.

#### Lost Mesa Group

MAP REFERENCE: V-45

ALTERNATE NAME/NUMBER: Guardian Pueblo, Tcamahia Pueblo, Segitzin Ruin,

NA 4075, NA 7519A, NA 7520B, NA 7520C, Segazlin

Mesa

### LOCATION:

This series of sites covers the top of a small, isolated mesa located about five miles east of the crest of Navajo Mountain and 2.5 miles north of the Arizona - Utah border in extreme southern San Juan County, Utah.

#### **DESCRIPTION:**

The mesa is covered with a number of contemporaneous Tsegi phase communities consisting of masonry roomblocks, circular, subterranean kivas, courtyards, storage units, and other associated features.

# SOURCE OF COLLECTION:

In 1930, tree-ring material was collected during excavations by both Byron Cummings for the Arizona State Museum and by the Van Bergen - Los Angeles County Museum Expedition directed by Arthur Woodward. The bulk of the specimens from these sites, however, were secured by the Museum of Northern Arizona Glen Canyon Project, directed by A. J. Lindsay, Jr., during excavations in 1961.

# **REFERENCES:**

Site Description: Cummings 1941, 1945; Lindsay, Ambler, Stein, and

Hobler 1968

Published Dates: Lindsay, Ambler, Stein, and Hobler 1968; Smiley

1951

## DATES:

Guardian	Pueblo	Room 6	NΔ	7520C.	Kiva

F-6522	1160p	- 1249vv	F-336-1	1201	- 1240vv
F-6525	1173	- 1263+v	F-333	1197p	- 1246vv
F-6523	1226p	- 1265vv	F-334	1243p	- 1272v
F-6524	1195p	- 1269B		-	

# Lost Mesa Group, continued

# DATES: (continued)

	NA 7520B,	Unit 1,	Room 3	Tcamahia Pue	blo, Ro	om	11
	F-6514	1241p	- 1270v	F-6475			
				F-6472			1260vv
	NA 7520B,	Unit 1,	Room 4	F-6473	1235	-	1268vv
;	F-6502	1235p	- 1270v	Tcamahia Pue	blo, Ro	om	12
	NA 7520B,	Unit 1,	Room 6a	F-6468	1196p	-	1231vv
	F-6517	-	- 1262vv	Tcamahia Pue	blo, Ro	om	13
	F-6519	1197 <sub>P</sub>	- 1268c				
	F-6518	1218p	- 1268r	F-6483-1	1223p	_	1263vv
		_		F-6481	1216p	_	1275v
	Tcamahia H	Pueblo,	Kiva 1		•		
				Tcamahia Pue	blo, Ro	om	15
	NMA-1	1191p	- 1263v				
	NMA-2	1179p	- 1263+v	F-6478	1197	_	1214vv
	NMA-3	1190 <sub>p</sub>	- 1264v				
	Tcamahia H	Pueblo, 1	Room 1				

# Tcamahia Pueblo, Room 3

F-6460	1182p	- 1223vv
F-6457	1180p	- 1231v
F-6459	1203p	- 1240vv
F-6461	1224p	- 1260vv
F-6465	1142p	- 1261vv
F-6463	1168p	- 1262r
F-6454	1176p	- 1271rB

F-6453 1215p - 1262r

# **COMMENT:**

The dates from this series of sites confirms the Tsegi phase occupation of Lost Mesa. Since the sites have recently been treated in a thorough monograph, further comment will be withheld.

#### Upper Desha Pueblo

MAP REFERENCE: V-46

ALTERNATE NAME/NUMBER: NA 5815

#### LOCATION:

Upper Desha Pueblo is west of Desha Creek on the flanks of Navajo Mountain, extreme southern San Juan County, Utah. It is approximately five airline miles northeast of the summit of Navajo Mountain.

# **DESCRIPTION:**

This is a masonry pueblo located on a mesa and on the talus slope below. It is basically a Tsegi phase community of late Pueblo III time.

### SOURCE OF COLLECTION:

Tree-ring materials were collected during excavation in 1961 by the Museum of Northern Arizona Glen Canyon Project under the direction of A. J. Lindsay, Jr.

#### REFERENCES:

Site Description: Lindsay, Ambler, Stein, and Hobler 1968

Published Dates: in above

#### DATES:

Kiva 1		Room 3	
F-6432	804p - 1113vv	F-6423-2	1213 - 1249vv
F-6437	1194p - 1260vv	F-6425	1234 - 1259vv
F-6441	1195p - 1261vv		
F-6439	1227p - 1261v	Room 8	
F-6438	1231p - 1261r		
F-6440	1232p - 1261r	F-6428	1163 - 1265++vv
F - 6436	1164p - 1261B		

### **COMMENT:**

The construction of the kiva at Upper Desha Pueblo is confidently placed at A.D. 1261 and the other dates serve to confirm the Tsegi phase occupation.

### NA 7549

MAP REFERENCE: V-47

ALTERNATE NAME/NUMBER: None known

# LOCATION:

The site is west of Desha Creek on the flanks of Navajo Mountain, extreme southern San Juan County, Utah. It is about five airline miles northeast of the summit of Navajo Mountain.

### **DESCRIPTION:**

NA 7549 is a small masonry pueblo with a rectangular masonry kiva with wall niches, bench, slab-lined firepit, deflector, ventilator, sipapu, and ladder rest.

### SOURCE OF COLLECTION:

The kiva was excavated in 1961 by the Museum of Northern Arizona Glen Canyon Project under the direction of A. J. Lindsay, Jr.

### **REFERENCES:**

Site Description: Lindsay, Ambler, Stein, and Hobler 1968

Published Dates: in above

#### DATES:

Kiva 1

F-6487 1170p - 1204v

### COMMENT:

No comment is based on this single, non-cutting, date.

#### Sand Dune Cave

MAP REFERENCE: V-49

ALTERNATE NAME/NUMBER: NA 7523

### LOCATION:

Sand Dune Cave is on the flanks of Navajo Mountain in extreme southern San Juan County, Utah. It is about halfway between Lost (Segazlin) Mesa and Little Navajo Mountain and approximately four airline miles east-northeast of the summit of Navajo Mountain.

#### **DESCRIPTION:**

The site is a cave in Navajo sandstone averaging about six meters wide and 30 meters deep with cists and trash. The occupation ranges from Basketmaker II to Pueblo III with Basketmaker II and Pueblo II best represented.

### SOURCE OF COLLECTION:

The cave was excavated in 1961 by the Museum of Northern Arizona Glen Canyon Project under the direction of A. J. Lindsay, Jr.

### **REFERENCES:**

Site Description: Lindsay, Ambler, Stein, and Hobler 1968

Published Dates: in above

#### DATES:

### Hearth 9a

F-6338	373p	- 521 <del>+</del> vv	F-6336	444	_	672vv
F-6320	407	- 577 <del>vv</del>	F-6330	564	-	676vv
F-6329	404	- 607vv	F-6321	464 <u>+</u>	-	679vv
F-6326	503	- 653vv	F-6327	421	_	682vv
F-6322	399p	- 666vv	F-6324	493	٠-	685vv
F-6333	424	- 669vv	F-6331	338p	-	696 <del>+v</del> v

# Sand Dune Cave, continued

# DATES: (continued)

Between Hearths 9a and 9b

F-6346 F-6340 F-6344	361 - 495vv 349p - 544vv 340p - 619++vv	F-6342 F-6349 F-6345	457 - 651vv 520 - 655vv 498 - 667vv
F-6343	410 - 639vv	F-6350	412 - 701++vv
Hearth 9b			
F-6374	338p - 491vv	F-6354	366 - 601vv
E 6251	•	E 6277	274 622
F-6351	339p - 515+vv	F-6377	374 <b>–</b> 622vv
F-6353	346p - 553vv	F-6360	374p - 653vv
F-6355	401 - 571vv	F-6373	444 - 655vv

# **COMMENT:**

If the dates are in real association with Basketmaker II materials, this extends the dating of Basketmaker II in the Navajo Mountain area some 200-300 years beyond the traditional end date. However, the possibility of mixing in cave deposits cannot be discounted.

#### Small Jar Pueblo

MAP REFERENCE: V-50

ALTERNATE NAME/NUMBER: NA 7537

#### LOCATION:

Small Jar Pueblo is located just north of and below Lost (Segazlin) Mesa on the flanks of Navajo Mountain in extreme southern San Juan County, Utah. It is approximately five airline miles east of the summit of Navajo Mountain and three miles north of the Utah - Arizona border.

#### **DESCRIPTION:**

This is a small masonry and jacal pueblo of six rooms in a linear arrangement and an associated keyhole-shaped kiva.

### SOURCE OF COLLECTION:

Small Jar Pueblo was excavated in 1961 by the Museum of Northern Arizona Glen Canyon Project under the direction of A. J. Lindsay, Jr.

#### REFERENCES:

Site Description: Lindsay, Ambler, Stein, and Hobler 1968

Published Dates: in above

# DATES:

Room 1			Room 4		
F-6416	748 <u>+</u>	- 909vv	F-6410 F-6413	741 <u>+</u> p 805p	- 927vv - 962vv
Room 6			F-6414 F-6412	992 967p	- 1063vv - 1109vv
F-6401 F-6409	876 <u>+</u> p 626p	- 1065vv - 1076vv	F-6411	847 <u>+</u> p	- 1110+vv
Trash-TT 4					
F-6381	869	- 919vv			

#### **COMMENT:**

Although no cutting dates are available, the construction of this site would seem to fall somewhat earlier than the Tsegi phase occupation on Lost Mesa.

### Pottery Pueblo

MAP REFERENCE: V-54

ALTERNATE NAME/NUMBER: NA 7713, Henry Mts. 14:7 (GP)

### LOCATION:

This ruin covers the top of an isolated butte on the eastern edge of Paiute Mesa, overlooking Nokai Canyon in extreme southern San Juan County, Utah. It is approximately seven miles north of the Arizona - Utah border.

### **DESCRIPTION:**

Pottery Pueblo is a large Tsegi phase community consisting of about 150 rooms clustered around courtyards, five kivas, and many associated features.

### SOURCE OF COLLECTION:

Tree-ring specimens were collected during excavation in 1962 by the Museum of Northern Arizona Glen Canyon Project under the direction of A. J. Lindsay, Jr.

### **REFERENCES:**

Site Description: None

Published Dates: None

#### DATES:

Room 48			Room 27		
F-6575 F-6587 F-6588	1104	- 1156vv - 1158vv - 1178+vv	F-6558 F-6565		- 1231++v - 1245++v
1 0500	10,0	1170111	Burial 13		
			F-6595	1172	- 1240r

#### COMMENT:

The few dates from this large site do not allow specific statements regarding construction, but only serve to reinforce the archaeological placement of the site.

### Neskahi Village

MAP REFERENCE: V-55

ALTERNATE NAME/NUMBER: NA 7719

### LOCATION:

Neskahi Village is centrally located on Paiute Mesa, on the west (left) bank of Neskahi Wash, in extreme southern San Juan County, Utah. It is about five miles north of the Arizona - Utah border.

# **DESCRIPTION:**

This village is a rather unique combination of seven surface masonry rooms aligned in a straight roomblock with 18 pithouses enclosed by a masonry wall forming a D-shaped pattern with the roomblock. A circular kiva is located in the plaza. An older kiva, overbuilt by the wall, and perhaps six of the pithouses belong to an earlier horizon. The ceramic assemblage covers the full range of Pueblo III.

### SOURCE OF COLLECTION:

Collection was made during excavation in 1962 by the Museum of Northern Arizona Glen Canyon Project under the direction of A. J. Lindsay, Jr.

#### **REFERENCES:**

Site Description: None

Published Dates: None

# DATES:

#### General Excavation

F-6611	842	- 1049 <del>++</del> vv	F-6612	1061p	- 1158+vv
F-6662	1032p	- 1105vv	F-6609	1049	- 1183vv
F-6654	956	- 1129vv	F-6652	1120	- 1219vv
F-6608	931p	- 1142vv	F-6655	1123	- 1229vv
F-6604	995+	- 1152vv	F-6653	961	- 1235vv

# Neskahi Village, continued

# DATES: (continued)

	Pithouse 3			Pithouse 8 (	continued)
,	F-6616 F-6612 F-6614 Pithouse 5	1061p	- 1145++v - 1158+vv - 1263+v	F-6628 F-6630 F-6627 F-6625 F-6631	1077 - 1251v 1193p - 1253v 1228p - 1260v 1221p - 1269r 1222p - 1269c
	F-6646	917p	- 1090 <del>++</del> vv	Pithouse 13	
	Pithouse 6			F-6658	841p - 1082vv
	F-6617	1037p	- 1221++vv	F-6660 F-6659	866 <u>+</u> p - 1130vv 1052p - 1206vv
	Pithouse 7B			Pithouse 14	
	F-6645	948 <u>+</u> p	- 1134vv	F-6651	1219p - 1248r
	Pithouse 8			Kiva 2	
	F-6644 F-6651 F-6643	889 972 <u>+</u> p 986p		F-6657	962p - 1065vv

# COMMENT:

Pithouse 8, Pithouse 14, and probably Pithouse 3 were occupied during the Tsegi phase component at the site. The other dates, although less specific, agree with the general Pueblo III construction and occupation.

### Alkali Ridge

MAP REFERENCE: W-1

ALTERNATE NAME/NUMBER: Abajo 7:13, LA 1280

#### LOCATION:

This well known site is situated on a mesa between southward flowing canyons some seven miles east of Blanding, San Juan County, Utah.

### DESCRIPTION:

Alkali Ridge is a large Basketmaker III - Pueblo I village with at least 16 pithouses and long rows of surface structures. These latter - about 130 storage and 25 living rooms - were constructed of masonry, jacal, and adobe. A few Basketmaker pithouses underlay this major occupation and smaller Pueblo II rooms and kivas were superimposed on it.

### SOURCE OF COLLECTION:

Specimens were collected during excavation in 1933 by the Peabody Museum, Harvard University, Expedition under the direction of J. O. Brew and sent to the Laboratory of Anthropology. Later, in 1941, Deric O'Bryan collected a few more specimens for Gila Pueblo.

### **REFERENCES:**

Site Description: Brew 1946

Published Dates: Smiley 1951; Stallings 1937

#### DATES:

Room 11A Room 220A

GP-5946 688p - 778+v GP-5961 653 - 769v

#### **COMMENT:**

Fewer dates are presented here than in Brew (1946: 90). The eight dates originally derived by Gila Pueblo have been reduced to a single date since all eight represented but a single tree. The specimens dated by the Laboratory of Anthropology were evidently returned to the Peabody Museum. At any rate, they are not now housed with the Laboratory's collection and thus could not be verified.

### Recapture Creek Area

MAP REFERENCE: W-2

ALTERNATE NAME/NUMBER: None known

### LOCATION:

This site is probably in Recapture Creek east or northeast of Blanding, San Juan County, Utah.

# **DESCRIPTION:**

Nothing is known about this site except that it was described as a small cliff dwelling.

### SOURCE OF COLLECTION:

This log was sent to the Museum of Northern Arizona by Mr. K. H. Fridal, Jr. of Tremonton, Utah in 1942.

### **REFERENCES:**

Site Description: None

Published Dates: None

### DATES:

No provenience

F-5388 1181p - 1236rG

### COMMENT:

No comment is based on this isolated date.

#### Holly House

MAP REFERENCE: W-4

ALTERNATE NAME/NUMBER: Colorado A:9:9 (GP)

#### LOCATION:

Holly House is part of the Keeley Group of Hovenweep National Monument lying just east of the Utah - Colorado border and approximately 25 miles west of Cortez, Montezuma County, Colorado.

### DESCRIPTION:

This is a fairly large masonry pueblo built on the edge of Holly Canyon. It is rectangular in shape and multi-storied. As with most of the Hovenweep-type ruins, its construction has been placed in Pueblo III.

### SOURCE OF COLLECTION:

A. E. Peterson collected a specimen for the National Park Service in 1938 and Deric O'Bryan collected additional material for Gila Pueblo in 1941.

### **REFERENCES:**

Site Description: Fewkes 1918, 1919, 1925

Published Dates: None

### DATES:

No provenience

HOV-10 956+ - 1168++vv

#### COMMENT:

Some confusion surrounds this specimen. A section of the same tree, carrying a different catalogue number, also comes from the Square Tower Group. Whether this represents a simple mistake in provenience or the sharing of construction material from the same tree by two widely separated communities is not known.

### Square Tower Group

MAP REFERENCE: W-7

ALTERNATE NAME/NUMBER: Abajo 12:2 (GP)

### LOCATION:

This group is a section of Hovenweep National Monument at the head of Ruin Canyon, a northward tributary of McElmo Creek. It lies a few miles west of the Utah - Colorado border in San Juan County, Utah.

### **DESCRIPTION:**

The Square Tower Group consists of 15 or more masonry structures including cliff dwellings, isolated towers, and pueblos. Many are multi-storied and incorporate circular kivas with Mesa Verde characteristics.

#### SOURCE OF COLLECTION:

A. E. Peterson collected a number of specimens for the National Park Service in 1938 as did Deric O'Bryan in 1941 for Gila Pueblo.

### **REFERENCES:**

Site Description: Fewkes 1918, 1919, 1925; Riley 1950; Schulman 1950

Published Dates: None

#### DATES:

No provenience

HOV-1 956+ - 1168++vv HOV-2 885+p - 1181vv

#### **COMMENT:**

See the comment for Holly House.

#### Five Kiva House

MAP REFERENCE: W-8

ALTERNATE NAME/NUMBER: NA 3316, LA 2093

### LOCATION:

Five Kiva House is in a cave on the right bank of Westwater Canyon, an eastern tributary of Cottonwood Creek, about three miles southwest of Blanding, San Juan County, Utah.

#### DESCRIPTION:

The site has five circular kivas and approximately 20 ground floor rooms associated. There is some evidence for a second story. The ceramic assemblage indicated a Pueblo III horizon of Mesa Verde affiliation.

#### SOURCE OF COLLECTION:

Two beam specimens were collected in 1936 by Deric O'Bryan and Zeke Johnson for the National Park Service.

### REFERENCES:

Site Description: Stallings 1936

Published Dates: Smiley 1951; Stallings 1936, 1937

### DATES:

No provenience

LA-U-3 1201p - 1243rG LA-U-4 1155p - 1243rG

## COMMENT:

The two cutting dates are clear evidence of some construction activity in A.D. 1243.

#### Butler Wash Area

MAP REFERENCE: W-9

ALTERNATE NAME/NUMBER: None known

# LOCATION:

The sites are located in caves near the head of the northern branch of Butler Wash, a northern tributary of the San Juan River, and approximately 10 miles southwest of Blanding, San Juan County, Utah.

# **DESCRIPTION:**

There may be more than one site involved here. The only description discusses a pithouse(?) buried in alluvium at the bottom of an arroyo and a cave containing a "house of the pueblo type."

# SOURCE OF COLLECTION:

David W. Rial collected 13 wood specimens and seven charcoal specimens in 1947 during explorations for the Carnegie Museum.

### **REFERENCES:**

Site Description: None; but see Sharrock and Keane 1962

Published Dates: Schulman 1950; Smiley 1951

### DATES:

No provenience

GP-6021 1064p - 1165r DWR-5 1130+p - 1250cGB

#### COMMENT:

Both of these specimens are wood and presumably came from the pueblo structure.

#### Fable Valley Group

MAP REFERENCE: W-10

ALTERNATE NAME/NUMBER: High Cliff House, Fable Valley Tower,

Inaccessible Cave, Utah 42 Sa 799

## LOCATION:

These sites are in Fable Valley, a southern tributary of Gypsum Canyon which flows into the Cataract Canyon of the Colorado River. The Valley is about 20 miles north of Natural Bridges National Monument in San Juan County, Utah.

### **DESCRIPTION:**

The sites are mainly small masonry cliff dwellings and are poorly described.

### SOURCE OF COLLECTION:

Specimens were collected, probably in 1946 or 1947, by David W. Rial during exploration for the Carnegie Museum.

### **REFERENCES:**

Site Description: Sharrock and Keane 1961

Published Dates: Sharrock and Keane 1962: 8

### DATES:

Cliff House (probably 42 Sa 799)

GP-6019 504p - 644rLG

### COMMENT:

A date of A.D. 1220 previously derived by Gila Pueblo was in error. The specimen must be a reused beam or have actually come from an earlier Basketmaker site.

#### Utah 42 Sa 1011

MAP REFERENCE: W-14

ALTERNATE NAME/NUMBER: None known

### LOCATION:

This site is in the Cedar Mesa region of San Juan County, Utah, near the headwaters of the Grand Gulch. It is about 10 miles southeast of Natural Bridges National Monument.

### **DESCRIPTION:**

Utah 42 Sa 1011 is a Navajo site with two forked-stick hogans, a cribbed hogan, and a forked-stick sweatlodge.

### SOURCE OF COLLECTION:

Specimens were collected during survey and testing by the University of Utah Glen Canyon Project in 1962.

### **REFERENCES:**

Site Description: Day 1964

Published Dates: in above

### DATES:

#### No provenience

```
1664p
UUM-115
                  - 1874++vv
UUM-108
          1624+p - 1875++G
UUM-109
          1577<u>+</u>p - 1878v
UUM-112
          1622p
                  - 1880v
UUM-111
          1557p
                  - 1880+rB
UUM-110
          1648p
                  - 1881+rB
UUM-114
                  - 1882G
          1719p
```

### COMMENT:

The construction of the Navajo community probably took place shortly after A.D. 1880.

### Ridge Site

MAP REFERENCE: W-17

ALTERNATE NAME/NUMBER: Utah 42 Sa 45

### LOCATION:

The Ridge Site is near the eastern edge of Beef Basin in northern San Juan County, Utah. The basin lies north of Elk Ridge and about 35 airline miles northwest of Monticello, San Juan County, Utah.

#### **DESCRIPTION:**

The site has a linear row of five masonry rooms with a masonry wall enclosing a plaza to the south. Two circular kivas were located in the plaza. A semisubterranean room and a pithouse were also located south of the roomblock. Decorated ceramics were mainly Mancos Black-on-white and early Mesa Verde Black-on-white.

### SOURCE OF COLLECTION:

Tree-ring material was collected during excavation in 1953 by the University of Utah under the direction of Jack R Rudy.

#### **REFERENCES:**

Site Description: Rudy 1955

Published Dates: Bannister 1964

### DATES:

Room 6

BBU-2 1119+p - 1219+vv

#### COMMENT:

One of the dates published in Bannister (1964) was not verified during the present analysis. No further comment is made on the single valid 13th century date.

#### L-House

MAP REFERENCE: W-18

ALTERNATE NAME/NUMBER: Utah 42 Sa 207

#### LOCATION:

This site is in Beef Basin, north of the main drainage, in northern San Juan County, Utah. The basin lies north of Elk Ridge and about 35 airline miles northwest of Monticello, San Juan County, Utah.

### **DESCRIPTION:**

L-House is a masonry pueblo with an L-shaped roomblock of seven rooms, two plazas outlined by walls, two circular kivas with pilasters and southern recesses, and a semisubterranean room outside, but attached to, the main plaza. The site is placed in Pueblo III Mesa Verde tradition by ceramics and architecture.

### SOURCE OF COLLECTION:

The site was excavated and specimens collected in 1953 by the University of Utah under the direction of Jack R Rudy.

### **REFERENCES:**

Site Description: Rudy 1955

Published Dates: Bannister 1964

### DATES:

Large Kiva

BBU-4 1048+p - 1232B

#### **COMMENT:**

The single cutting date is in good agreement with the placement of the site based on ceramics.

#### Utah 42 Sa 222

MAP REFERENCE: W-20

ALTERNATE NAME/NUMBER: None known

### LOCATION:

The site is in Beef Basin, north of Elk Ridge and about 35 airline miles northwest of Monticello, San Juan County, Utah.

### **DESCRIPTION:**

Utah 42 Sa 222 is a cliff dwelling, but nothing further is known of its characteristics.

### SOURCE OF COLLECTION:

A single wood specimen was obtained in 1953 during the University of Utah operations in Beef Basin under the direction of Jack R Rudy.

### **REFERENCES:**

Site Description: None

Published Dates: Bannister 1964

#### DATES:

No provenience

BBU-12 1127p - 1223v

#### **COMMENT:**

No comment is based on this single, non-cutting, date.

#### Utah W:5:13 (ASM)

MAP REFERENCE: W-25

ALTERNATE NAME/NUMBER: None known

# LOCATION:

Utah W:5:13 (ASM) is located on the right bank of Tuwa Canyon, an eastern tributary of Armstrong Canyon entering approximately one and one-half miles upstream from the confluence of White and Armstrong Canyons in Natural Bridges National Monument, San Juan County, Utah.

### **DESCRIPTION:**

The site is a small Pueblo III cliff dwelling with six contiguous rooms of masonry and jacal and a rectangular roofed kiva.

### SOURCE OF COLLECTION:

Specimens were collected in 1960-61 by Philip M. Hobler during survey for the National Park Service.

## **REFERENCES:**

Site Description: None

Published Dates: None

# DATES:

Kiva

NBR-32 855± - 994+vv NBR-33 915p - 1132++v

#### **COMMENT:**

Both logs are far from cutting dates and probably represent either reused timbers or dead trees.

### Utah W:5:14 (ASM)

MAP REFERENCE: W-26

ALTERNATE NAME/NUMBER: None known

### LOCATION:

The site is in upper Armstrong Canyon, southeast of the headquarters of Natural Bridges National Monument and about five miles upstream from the junction of White and Armstrong Canyons in San Juan County, Utah.

### **DESCRIPTION:**

Utah W:5:14 (ASM) is a small rockshelter with two rectangular masonry rooms. It is of Pueblo III age and indefinite affiliation.

### SOURCE OF COLLECTION:

Tree-ring material was collected in 1960 during survey by Philip M. Hobler for the National Park Service.

# **REFERENCES:**

Site Description: None

Published Dates: None

#### DATES:

Room 1 (loose)

NBR-21 960+p - 1140++v

### COMMENT:

No comment can be based on this single date.

### Utah W:5:16 (ASM)

MAP REFERENCE: W-27

ALTERNATE NAME/NUMBER: None known

### LOCATION:

Utah W:5:16 (ASM) is in upper Armstrong Canyon, southeast of the headquarters of Natural Bridges National Monument and about five miles upstream from the confluence of White and Armstrong Canyons in San Juan County, Utah.

#### DESCRIPTION:

This is a small rockshelter containing five irregular masonry rooms and a masonry kiva. Ceramically, the occupation has been placed in Pueblo II - Pueblo III.

### SOURCE OF COLLECTION:

Specimens were collected in 1960 by Philip M. Hobler during survey for the National Park Service.

### **REFERENCES:**

Site Description: None

Published Dates: None

## DATES:

Loose near Room 5

NBR-23 801p - 1091++vv

#### **COMMENT:**

No meaningful comment can be based on this single, non-cutting, date.

### Utah W:5:113 (ASM)

MAP REFERENCE: W-29

ALTERNATE NAME/NUMBER: None known

### LOCATION:

Utah W:5:113 (ASM) is on the right bank of White Canyon, just below its junction with Burch Canyon and approximately 3.75 miles upstream from the junction of White and Armstrong Canyons in Natural Bridges National Monument, San Juan County, Utah.

### **DESCRIPTION:**

The site is a cliff dwelling with two kivas, four masonry rooms, and two storage cists. One of the kivas is circular with a cribbed roof construction. The ceramic assemblage is Pueblo III of Mesa Verde tradition.

# SOURCE OF COLLECTION:

Specimens were collected in 1960 by Philip M. Hobler during survey for the National Park Service.

### **REFERENCES:**

Site Description: Pierson 1957: 229

Published Dates: None

#### DATES:

Kiva 2

NBR-56 951p - 1084vv NBR-55 1027p - 1148vv NBR-57 1047 - 1150+vv

#### **COMMENT:**

The kiva at this site was probably constructed after A.D. 1150, but the ring loss on all specimens precludes a definite date.

#### Teepee Ruin

MAP REFERENCE: W-30

ALTERNATE NAME/NUMBER: Utah W:5:114 (ASM)

### LOCATION:

The site is on the right bank of White Canyon, below the mouth of Burch Canyon and about 3.25 miles upstream from the confluence of White and Armstrong Canyons in Natural Bridges National Monument, San Juan County, Utah.

## **DESCRIPTION:**

The Teepee Ruin receives its name from a series of circular storage rooms on a ledge with "teepee"-shaped roofs. On a lower ledge, there are rectangular masonry living rooms and three rectangular kivas, one with intact roof. The ceramic material indicates a Pueblo III occupation of Mesa Verde affiliation.

#### SOURCE OF COLLECTION:

Tree-ring materials were collected in 1960 by Philip M. Hobler during survey for the National Park Service. A single specimen was collected before 1959 by Park Service personnel, possibly J. L. Nusbaum.

## **REFERENCES:**

Site Description: Pierson 1957

Published Dates: None

#### DATES:

Feature 1 (Kiva) Feature 6 (Kiva)

NBR-60 1163p - 1251rGB NBR-59 903p - 1153++c

Feature 4

NBR-58 1056p - 1167vv

#### COMMENT:

The cutting date at A.D. 1251 is in good agreement with the ceramic material and probably places the construction of Feature 1, a kiva.

#### Bare Ladder Ruin

MAP REFERENCE: W-32

ALTERNATE NAME/NUMBER: Utah W:5:118 (ASM), Site 9 (Steen), Hunsaki,

Henry 8:3 (GP)

#### LOCATION:

The Bare Ladder Ruin is on the right bank of White Canyon and approximately one and one-half mile upstream from the confluence of White and Armstrong Canyons in Natural Bridges National Monument, San Juan County, Utah.

### DESCRIPTION:

The site has a high ledge, reached by ladder, containing several living and storage rooms and a large circular surface kiva. A masonry wall both contains the fill and provides a parapet for the ledge. The lower section is built on talus and has many living and storage rooms and two roofed kivas.

### SOURCE OF COLLECTION:

Deric O'Bryan collected specimens for Gila Pueblo in 1941 as did Philip M. Hobler during survey for the National Park Service in 1960.

#### REFERENCES:

Site Description: Pierson 1957; Steen 1937

Published Dates: None

#### DATES:

South Kiva		North Kiva	
GP-4476 GP-4477 GP-4478 GP-4479	931 - 1041rB 622 - 1076++rB 1024p - 1125vv 733p - 1143rB	GP-4482 GP-4481 GP-4483 GP-4480	977 - 1136vv 961 - 1142rB 984 - 1147vv 838 - 1179++r
Kiva 1		Ladder	
NBR-73 NBR-64	898p - 1042vv 769p - 1140vv	NBR-66	1065p - 1137vv

### COMMENT:

Kiva 1 at the Bare Ladder Ruin is probably the same as either the South or the North Kiva. The range and type of dates from both kivas indicate reuse of timber, suggesting actual construction later than the dates indicate.

### Abajo 5:4 (GP)

MAP REFERENCE: W-35

ALTERNATE NAME/NUMBER: None known

### LOCATION:

The site is on the right bank of and near the head of the east fork of Grand Gulch, southwest of Elk Ridge and east of Natural Bridges National Monument in San Juan County, Utah.

# **DESCRIPTION:**

Abajo 5:4 (GP) is a small cliff dwelling with six masonry rooms.

# SOURCE OF COLLECTION:

Specimens were collected by Deric O'Bryan for Gila Pueblo in 1941.

### REFERENCES:

Site Description: None

Published Dates: None

### DATES:

No provenience

GP-4589 832 - 980++v

# COMMENT:

The single, non-cutting, date cannot be interpreted.

# Abajo 5:11 (GP)

MAP REFERENCE: W-38

ALTERNATE NAME/NUMBER: None known

# LOCATION:

Abajo 5:11 (GP) is on the right bank, and about one mile from the head, of the east fork of Grand Gulch. It is southwest of Elk Ridge and east of Natural Bridges National Monument in San Juan County, Utah.

### **DESCRIPTION:**

The site is a small cliff dwelling of a single room.

# SOURCE OF COLLECTION:

A single specimen was obtained by Deric O'Bryan for Gila Pueblo in 1941.

### **REFERENCES:**

Site Description: None

Published Dates: None

# DATES:

No provenience

GP-4587 806 - 1051++B

### COMMENT:

No comment is possible.

Utah W:5:39 (ASM)

MAP REFERENCE: W-42

ALTERNATE NAME/NUMBER: None known

#### LOCATION:

This site is located along a new road alignment on the mesa south of White Canyon and near the eastern edge of Natural Bridges National Monument, San Juan County, Utah.

### **DESCRIPTION:**

Utah W:5:39 (ASM) is a small surface site of two contiguous storage structures, one of which was slab-floored. Only a few sherds of plainware were found.

### SOURCE OF COLLECTION:

Tree-ring material was collected in 1964 by Albert H. Schroeder during salvage excavations for the National Park Service.

### **REFERENCES:**

Site Description: Schroeder 1965

Published Dates: in above

### DATES:

Room A

NBR-76 443 - 563+vv

### COMMENT:

The date, although not specific, does not conflict with the Basketmaker placement of the storage structures.

#### Utah W:5:50 (ASM)

MAP REFERENCE: W-43

ALTERNATE NAME/NUMBER: None known

### LOCATION:

Utah W:5:50 (ASM) is along a new road alignment on the mesa south of White Canyon and near the eastern edge of Natural Bridges National Monument, San Juan County, Utah.

# **DESCRIPTION:**

The site is a small surface storage unit of three contiguous slablined structures. The ceramic material was mainly of Basketmaker age in the fill, although some Pueblo II drift was found on the surface.

### SOURCE OF COLLECTION:

Albert H. Schroeder collected specimens in 1964 during salvage excavations for the National Park Service.

### **REFERENCES:**

Site Description: Schroeder 1965

Published Dates: in above

### DATES:

Room A			Room B		
NBR-78 NBR-79 NBR-80	485p - 432 <u>+</u> p - 530+p -	599vv	NBR-81 NBR-82		629vv 638++vv

### COMMENT:

The dates serve to confirm the Basketmaker occupation of the site.

#### Grand Gulch

MAP REFERENCE: W-45

ALTERNATE NAME/NUMBER: Site 74 (Nelson)

# **LOCATION:**

The sites are near the head of Grand Gulch near the mouth of Wetherill Canyon (a name that no longer appears on maps) and approximately 10 miles southeast of the headquarters of Natural Bridges National Monument in San Juan County, Utah.

# **DESCRIPTION:**

This category consists of two cliff dwellings of unknown characteristics except that one has a kiva.

# SOURCE OF COLLECTION:

Earl H. Morris collected two specimens in 1929 while with the Bernheimer Expedition. Earlier, in 1920, N. C. Nelson obtained cores from the larger site.

### REFERENCES:

Site Description: None

Published Dates: Douglass 1938; Smiley 1951

### DATES:

Site 74 Unknown site

GRG-4 690 - 1135vv GRG-5 1033p - 1133v

#### COMMENT:

No comment is based on these non-cutting dates from poorly described sites.

#### REFERENCES

### Aikens, C. Melvin

Excavations in Southwest Utah. <u>University of Utah</u>
Anthropological Papers, No. 76. Salt Lake City.

### Bannister, Bryant

Beef Basin, Utah, Tree-Ring Materials. <u>In</u> 1962 Excavations, Glen Canyon Area, by Floyd W. Sharrock, pp. 173-74.

<u>University of Utah Anthropological Papers</u>, No. 73. Salt Lake City.

### Brew, John Otis

Archaeology of Alkali Ridge, Southeastern Utah. <u>Papers of the</u>
<u>Peabody Museum of American Archaeology and Ethnology, Harvard</u>
<u>University</u>, Vol. 21. Cambridge.

# Cummings, Byron

1941 Segazlin Mesa Ruins. The Kiva, Vol. 7, No. 4, pp. 1-4. Tucson.

Some Unusual Kivas near Navajo Mountain. <u>The Kiva</u>, Vol. 10, No. 4, pp. 30-35. Tucson.

### Day, Kent C.

Survey and Tested Sites. <u>In</u> 1962 Excavations, Glen Canyon Area, by Floyd W. Sharrock, pp. 139-56. <u>University of Utah</u> Anthropological Papers, No. 73. Salt Lake City.

#### Douglass, A. E.

1938 Southwestern Dated Ruins: V. <u>Tree-Ring Bulletin</u>, Vol. 5, No. 2, pp. 10-13. Tucson.

#### Fewkes, J. Walter

- 1918 Prehistoric Ruins in Southwestern Colorado and Southeastern Utah. Smithsonian Miscellaneous Collections, Vol. 68, No. 12, pp. 108-33. Washington.
- 1919 Prehistoric Villages, Castles, and Towers of Southwestern Colorado. <u>Bureau of American Ethnology Bulletin</u>, No. 70. Washington.
- The Hovenweep National Monument. Annual Report of the Smithsonian Institution for 1923, pp. 465-80. Washington.

Fowler, Don D. and C. Melvin Aikens

1963 1961 Excavations, Kaiparowits Plateau, Utah. <u>University of Utah Anthropological Papers</u>, No. 66. Salt Lake City.

Lindsay, A. J., Jr., J. R. Ambler, M. A. Stein, and P. M. Hobler

Survey and Excavation North and East of Navajo Mountain, Utah, 1959 - 1962. <u>Museum of Northern Arizona Bulletin</u> 45. Flagstaff.

Lister, Robert H.

The Coombs Site. <u>University of Utah Anthropological Papers</u>, No. 41. Salt Lake City.

Lister, Robert H., J. Richard Ambler, and Florence C. Lister

The Coombs Site: Part II. <u>University of Utah Anthropological Papers</u>, No. 41. Salt Lake City.

Lister, Robert H. and Florence C. Lister

The Coombs Site: Part III, Summary and Conclusions. <u>University</u> of Utah Anthropological Papers, No. 41. Salt Lake City.

Morss, Noel

The Ancient Culture of the Fremont River in Utah. <u>Papers of</u> the Peabody Museum of American Archaeology and Ethnology, Harvard University, Vol. 12, No. 3. Cambridge.

Nusbaum, Jesse L.

A Basket-Maker Cave in Kane County, Utah; with notes on the artifacts by A. V. Kidder and S. J. Guernsey. Museum of the American Indian, Heye Foundation, Indian Notes and Monographs, No. 29. New York.

Pierson, Lloyd

A Brief Archaeological Reconnaissance of White Canyon, South-eastern Utah. <u>El Palacio</u>, Vol. 64, Nos. 7-8, pp. 222-30. Santa Fe.

Riley, Carroll L.

Defensive Structures in the Hovenweep Monument. <u>El Palacio</u>, Vol. 57, No. 11, pp. 339-44. Santa Fe.

### Rudy, Jack R

Archaeological Excavations in Beef Basin, Utah. <u>University of</u>
Utah Anthropological Papers, No. 20. Salt Lake City.

## Schroeder, Albert H.

Salvage Excavations at Natural Bridges National Monument.

<u>University of Utah Anthropological Papers</u>, No. 75,

<u>Miscellaneous Collected Papers</u>, No. 10, pp. 85-110. Salt Lake City.

# Schulman, Albert

Pre-Columbian Towers in the Southwest. <u>American Antiquity</u>, Vol. 15, No. 4, pp. 388-97. Menasha.

### Schulman, Edmund

1950 Miscellaneous Ring Records: I. <u>Tree-Ring Bulletin</u>, Vol. 16, No. 3, p. 21. Tucson.

# Sharrock, Floyd W. and Edward G. Keane

1962 Carnegie Museum Collection from Southeast Utah. <u>University of Utah Anthropological Papers</u>, No. 57. Salt Lake City.

### Smiley, Terah L.

A Summary of Tree-Ring Dates from some Southwestern Archaeological Sites. <u>University of Arizona Bulletin</u>, Vol. 22, <u>Laboratory of Tree-Ring Research Bulletin</u>, No. 5. Tucson.

# Stallings, W. S., Jr.

- Dates from Five Kiva House, Utah. <u>Tree-Ring Bulletin</u>, Vol. 3, No. 2, pp. 13-14. Tucson.
- 1937 Southwestern Dated Ruins: I. <u>Tree-Ring Bulletin</u>, Vol. 4, No. 2, pp. 3-5. Tucson.
- A Basketmaker II Date from Cave Du Pont, Utah. <u>Tree-Ring</u> Bulletin, Vol. 8, No. 1, pp. 3-6. Tucson.

#### Steen, Charlie R.

1937 Archeological Investigations at Natural Bridges National Monument. Southwestern Monuments Special Report, No. 17. Coolidge.

#### Wasley, William W.

The Archaeological Survey of the Arizona State Museum. Arizona State Museum, The University of Arizona, Tucson.

### PREVIOUS QUADRANGLE REPORTS

TREE-RING DATES FROM ARIZONA K: Puerco-Wide Ruin-Ganado Area, by Bryant Bannister, John W. Hannah, and William J. Robinson. 1966.

TREE-RING DATES FROM ARIZONA E: Chinle--De Chelly--Red Rock Area, by Bryant Bannister, Jeffrey S. Dean, and Elizabeth A. M. Gell. 1966.

TREE-RING DATES FROM ARIZONA N-Q: Verde--Showlow--St. Johns Area, by Bryant Bannister, Elizabeth A. M. Gell, and John W. Hannah. 1966.

TREE-RING DATES FROM ARIZONA J: Hopi Mesas Area, by Bryant Bannister, William J. Robinson, and Richard L. Warren. 1967.

TREE-RING DATES FROM ARIZONA C-D: Eastern Grand Canyon-Tsegi Canyon--Kayenta Area, by Bryant Bannister, Jeffrey S. Dean, and William J. Robinson. 1968.